Nevada County's Roadmap to Resilience

Nevada County Office of Emergency Services

May 23, 2023



Office of Emergency Services



Board of Supervisors 2023 Objective

Lead the community in all hazards planning, preparedness, response, and recovery with a focus on wildfire. Do this by focusing on improving countywide evacuation routes and safety, continuing to strengthen early alert and critical communication systems, partnering closely with residents and community partners in emergency preparedness, defensible space, home hardening, green waste disposal, and firesafe land stewardship

OES 2023 Goals



Build on our strong foundation
Work on developing strategic plans

- Strategic funding and grant prioritization
- Focus on landscape-scale projects and large community-scale projects
- Leverage and continue to build partnerships



Where are we? Where do we need to go?

- Wildfire and Winter Storms are disruptive and challenging
- Solutions are needed at the landscape, community, and individual level
- Community engagement is key
- We need a dynamic plan for disaster resilience
 - Prevention
 - Mitigation
 - Education



Roadmap to Resilience



VNEVADACOUNTY

Nevada County's Roadmap to Resilience

Holistic long-range vision...



Local Hazard Mitigation Plan



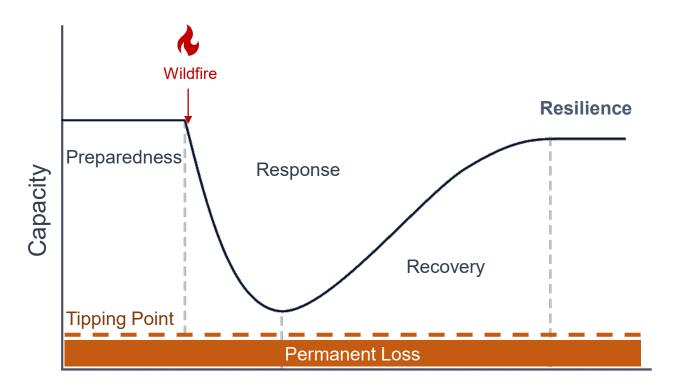
Community Wildfire Protection Plan







Resilience



 Capacity to withstand and recover from disaster(s)

- Disaster does not have to be a "tipping point"
- Investing in planning, mitigation, prevention, preparedness, and recovery
- Protecting what we value in our community



Time

Local Hazard Mitigation Plan

- Update of the current (2017) LHMP
- All hazards approach (includes wildfire)
- Establishes hazard and prioritization
- Supported by Wildfire Hazard Assessment
- Allows us to apply for FEMA HMGP funding

Status: Funded (FEMA-HMGP, DR-4558-288-088P) **Next Steps:** Consultant Contract and Kick-Off



EVADACOU

Community Wildfire Protection Plan



- Provide a "roadmap" for wildfire mitigation
- o Landscape and community scale
- Prioritize areas based on wildfire risk and community values
- Supports the County, the community, and partners

Status: Funded (CWDG, Agreement # pending)

Next Steps: Consultant Contract and

Kick-Off



Land Management Plan

- A "toolbox" of mitigation treatments for Nevada County
- Best-management practices specific to our landscape
- Increase the pace and scale of work
- o A component of the CWPP

Status: Funded (CWDG, Agreement # pending)

Next Steps: Release RFP and Identify Qualified Consultant



EVADACO

Evacuation Study



- Understand evacuation constraints and opportunities
- Identify priority areas for ingress and egress improvement
- Opportunity for community input

Status: Funded (CAL FIRE, 5GG21105) **Next Steps:** Consultant Contract and Kick-Off



Nevada County Community Wildfire Protection Plan



NEVADACOUN

What is a Community Wildfire Protection Plan (CWPP)?

- Healthy Forest Restoration Act
- o Plan for wildfire risk reduction
- Identify and prioritize areas for wildfire mitigation
- Versatile planning document
- Created by the community for the community



WEVADACOV

What does a CWPP Do?

It Does

- Create a collaborative wildfire planning document
- Create a roadmap for wildfire mitigation
- Consider multiple scales of hazard and risk
- Identify and prioritize areas for mitigation

It Does Not

- o Create rules or laws
- o Influence fire insurance
- Create a CEQA document or serve as environmental analysis
- Mandate what should or should not be done

It is a strategic, collaborative, and educational planning tool for at-risk communities



CWPP Requirements



- 1. Regional collaboration
- 2. Identify and prioritize areas for mitigation
- **3.** Identify strategies for reducing structural ignitability
- 4. Best management practices



Nevada County CWPP

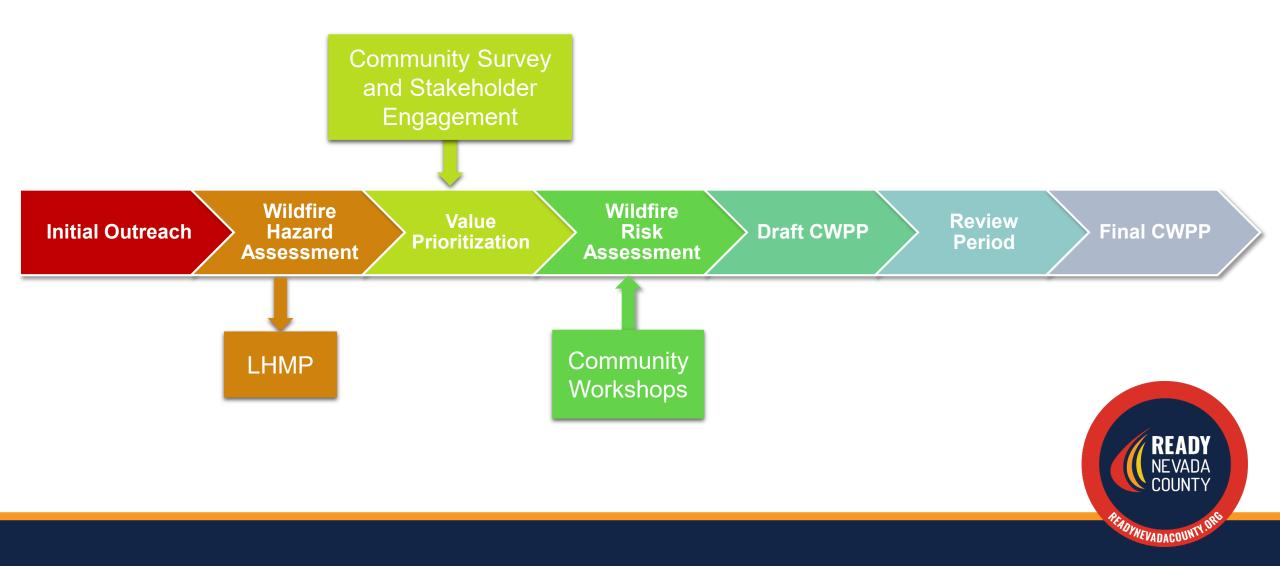
o More than just a document

- o 5 phase approach
 - 1. Outreach
 - 2. Wildfire Risk Assessment
 - 3. Land Management Plan
 - 4. CWPP Document
 - 5. CWPP Dashboard
- o 18-month program

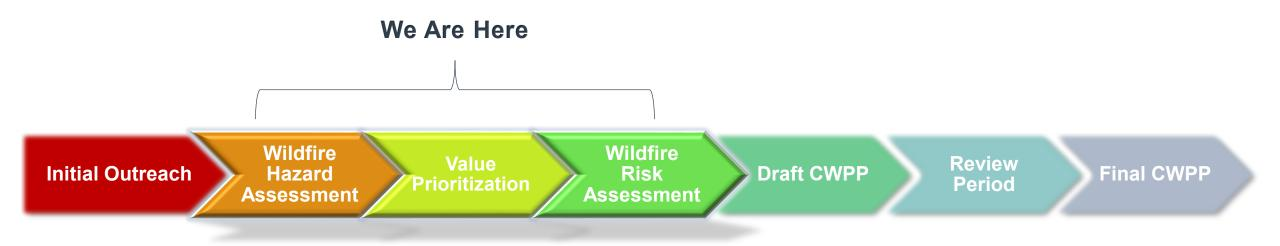


VEVADACOU

CWPP Flow Chart




CWPP Flow Chart





Wildfire Hazard vs. Wildfire Risk



Wildfire Hazard helps us understand our fire environment and *Wildfire Risk* helps us decide what to protect based on what we consider to be important

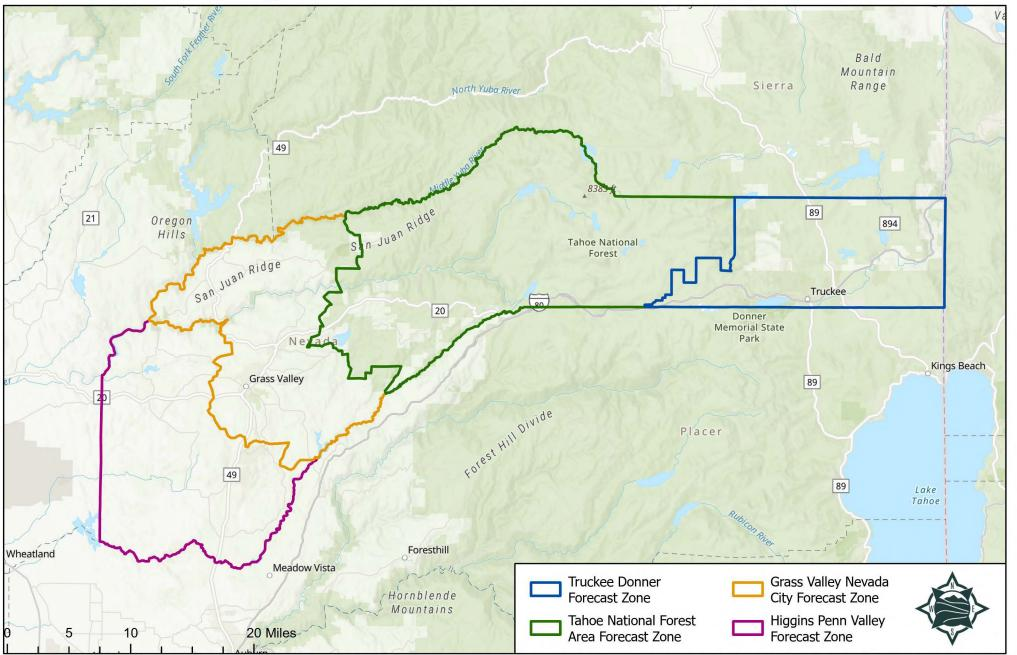
Wildfire Risk Assessment (Overall)

- Wildfire Hazard Assessment and Wildfire Risk Assessment
- Specific to Nevada County wildfire challenges
- Landscape and community scale
- o 4 forecast zones for the assessment



EVANACOL

Fire Modeling Forecast Zones



READY

NEVADA COUNTY

PEADYNEVADACOUNTY.ORD

Wildfire Hazard Assessment



• Fire behavior modeling

Comparative hazard analysis

Determines hazard priority areas
Worked collaboratively with CAL FIRE
Wrapped up modeling results in April
Fire Chiefs meeting in June



Wildfire Risk Assessment

Fire Risk Modeling

- Determines priority areas based on wildfire risk
 - Uses results from hazard assessment
 - High-value resources and critical assets' vulnerability to wildfire
 - CWPP Survey
 - Community values
 - Community priorities
- Project Priority Areas

In-progress



EVADACO\

The Community




- Crucial element of the process
- Worked in advance to establish community priorities and concerns
- Robust outreach and engagement strategy
- Multiple opportunities for public participation
 - Survey
 - Workshops
 - Public comment



Next Steps

Community Survey

- Help establish wildfire risk
- Establish the community priorities for mitigation
- Available online June 1st through August 31st
 - English and Spanish
- Social Media campaign
- Available at outreach events



Nevada County's Roadmap to Resilience

Local Hazard Mitigation Plan

paul.cummings@nevadacountyca.gov alex.keeble-toll@nevadacountyca.gov

Community Wildfire Protection Plan

alessandra.zambrano@nevadacountyca.gov craig.griesbach@nevadacountyca.gov

o Evacuation Study

sean.scales@nevadacountyca.gov

alex.keeble-toll@nevadacountyca.gov

Sign-up to attend Virtual Office Hours

alessandra.zambrano@nevadacountyca.gov

o Email OES with Evacuation Priorities

oes@nevadacountyca.gov

Take the CWPP Survey



Thank you



OYNEVADACOUNTY