#### **Creating Firewise Communities**



2010 National Fire Protection Association's Firewise Leadership Award Winner



#### Overview

- Scope and Purpose of Community Wildfire Protection Plan (CWPP)
- National Cohesive Wildland Fire Management Strategy
- Risk Analysis & WUI
- CWPP Projects
- Collaboration example = Western Nevada
  County Community Defense Project (WNCCDP)
- Firewise Communities

### Healthy Forest Restoration Act

- CWPP required for federal funding
- Analysis to protect
  "communities at risk"
- Define WUI
- National Cohesive
   Wildfire Management
   Strategy = Fire
   Adapted Communities
   aka help people help
   themselves



# National Cohesive Wildland Fire Management Strategy

- Restore and maintain resilient landscapes
- 2. Create Fire Adapted Communities

3. Safe and Effective wildland fire response

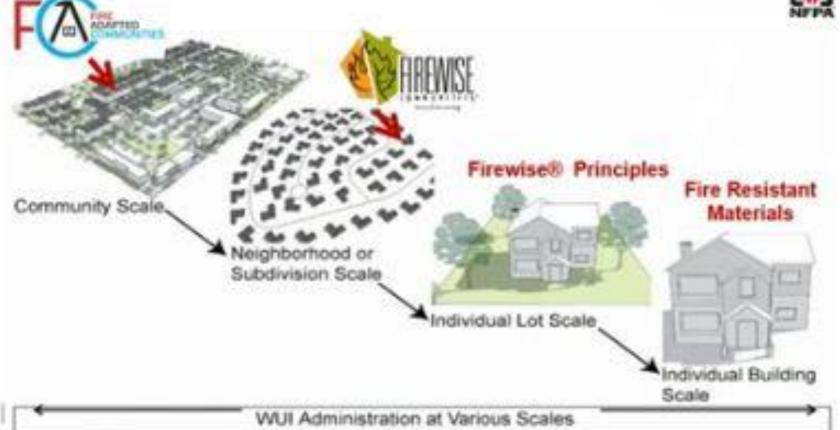


#### Considering the Whole Community

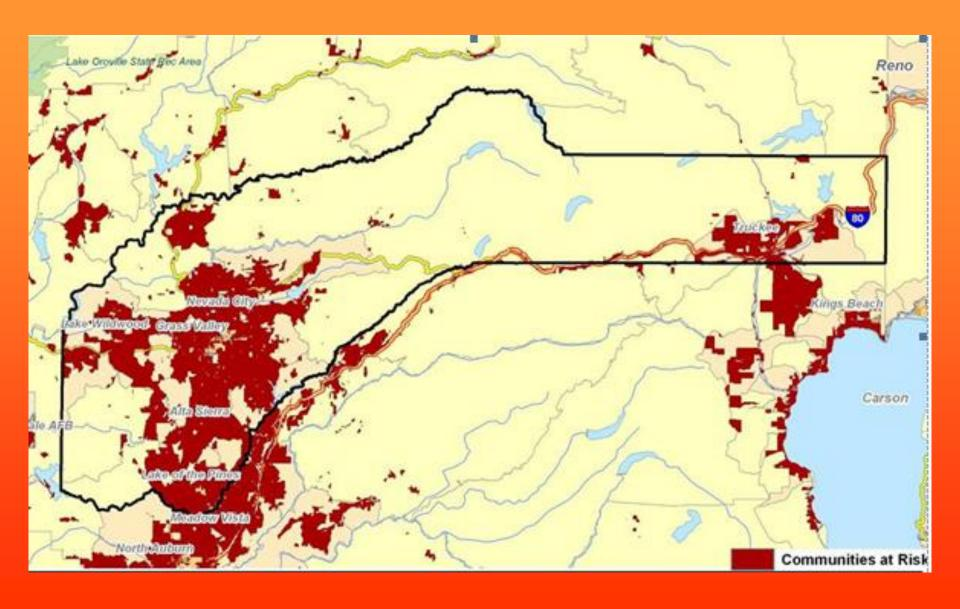
#### Firewise to Fire Adapted Communities (FAC)



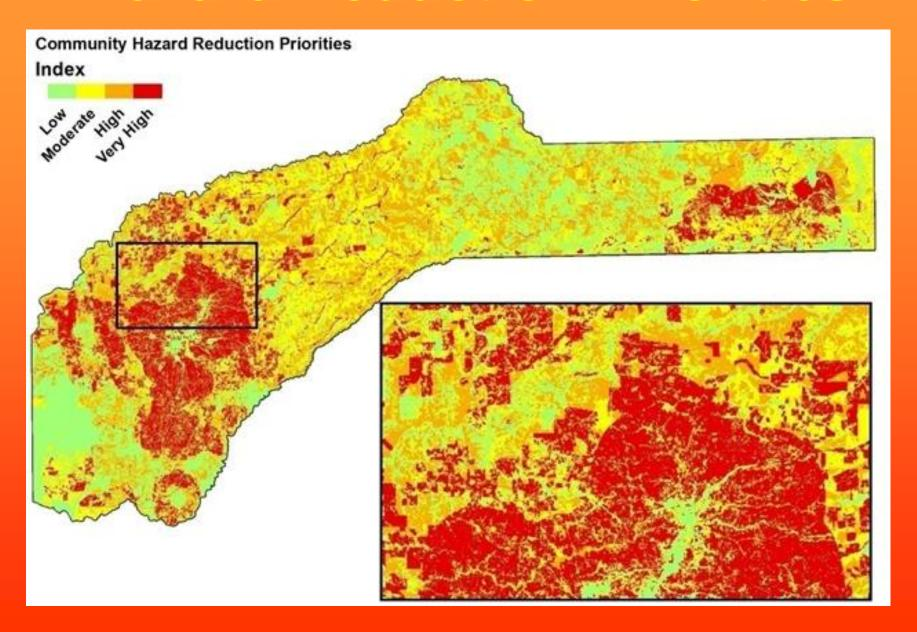




### Registered Communities at Risk




### **Hazard Reduction Priorities**

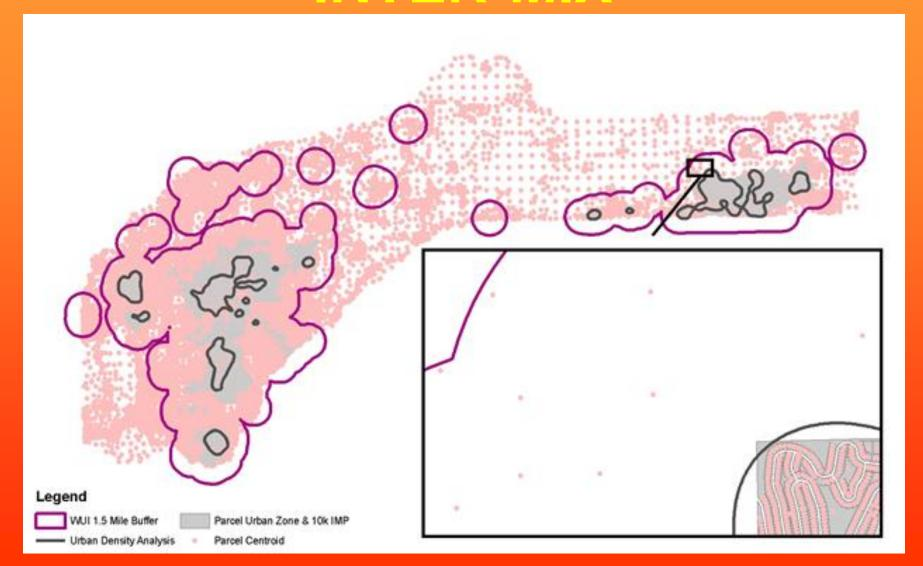


## Weighted Fire Hazard


Figure 6: FlamMap (Version 3.0) Model's Spatially Explicit Inputs and Outputs



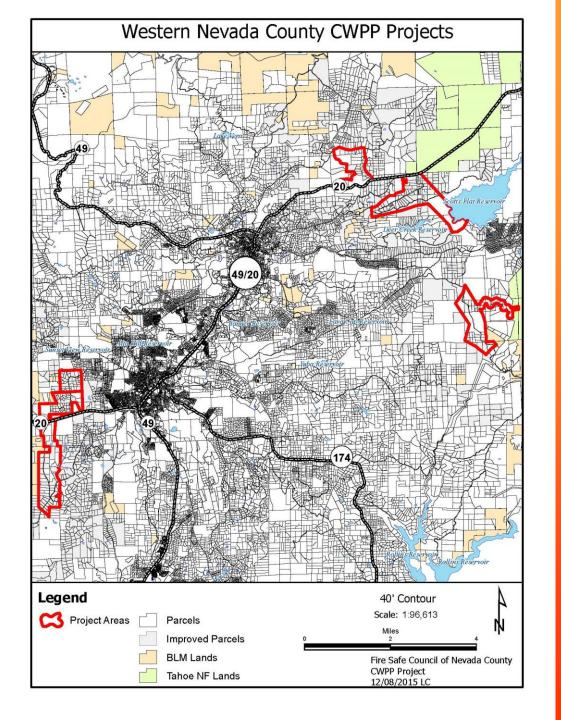
# Wildland-Urban Interface / INTER-MIX

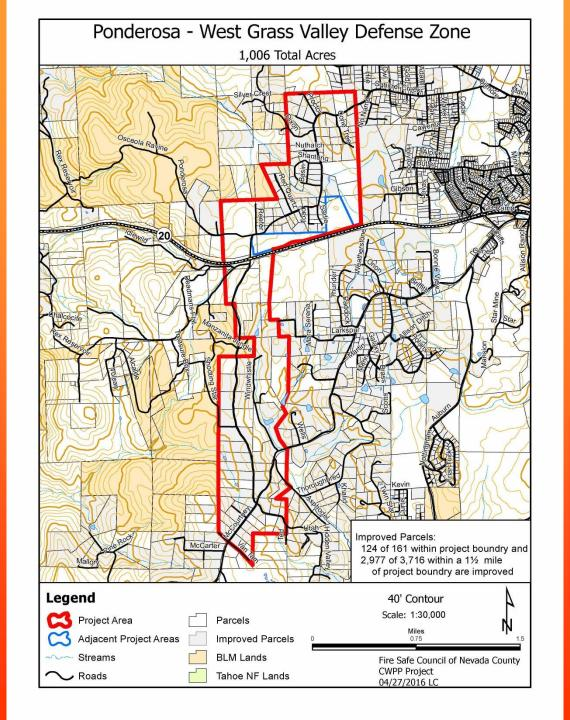


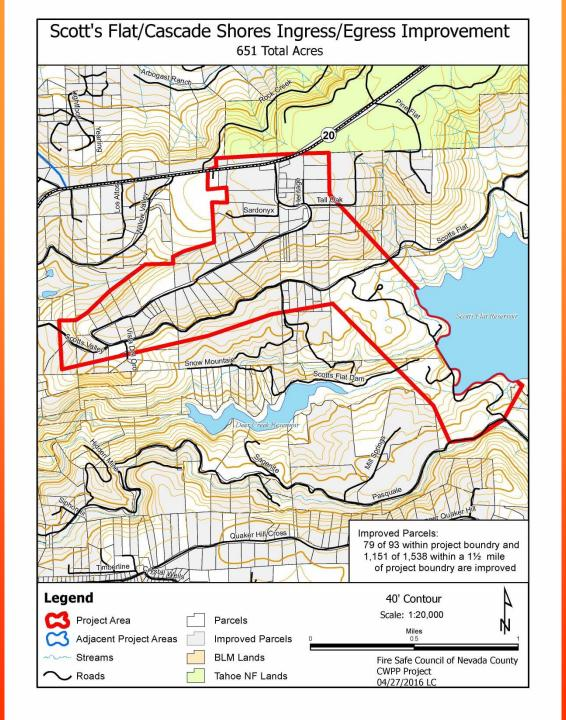
### **History of CWPP & Funding**

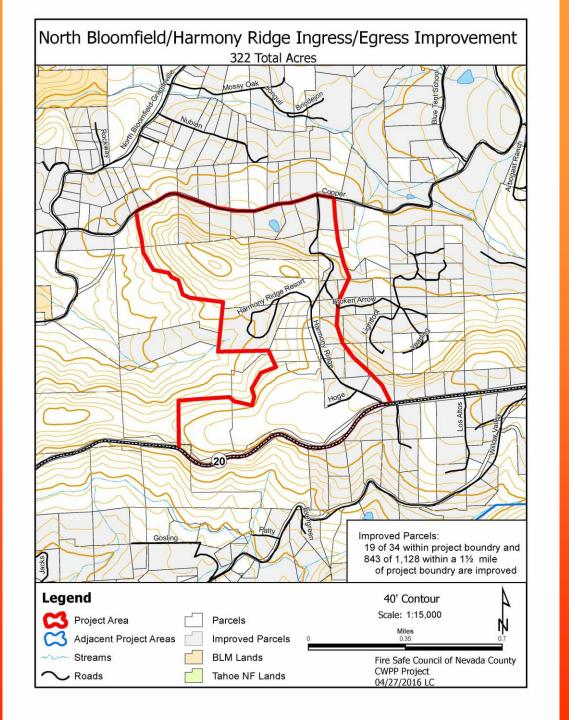


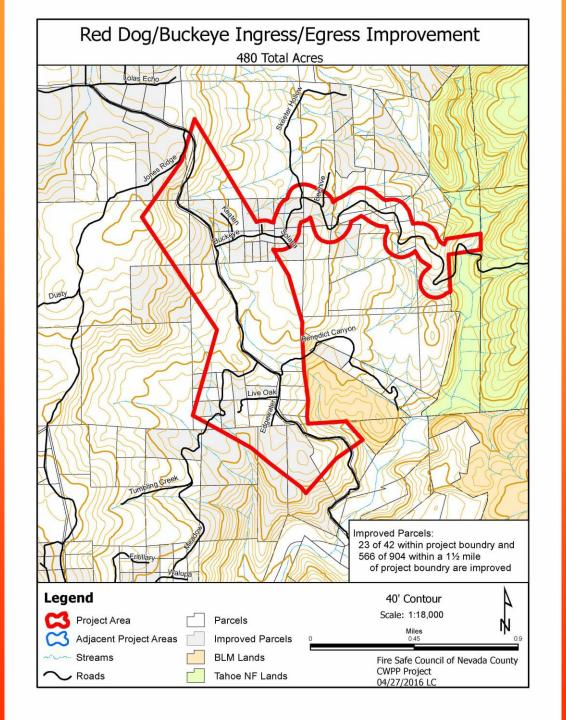
Implemented: Deer Creek Project; West I-80 Project; Alder Creek Project & Skislope Project from 2008-2013



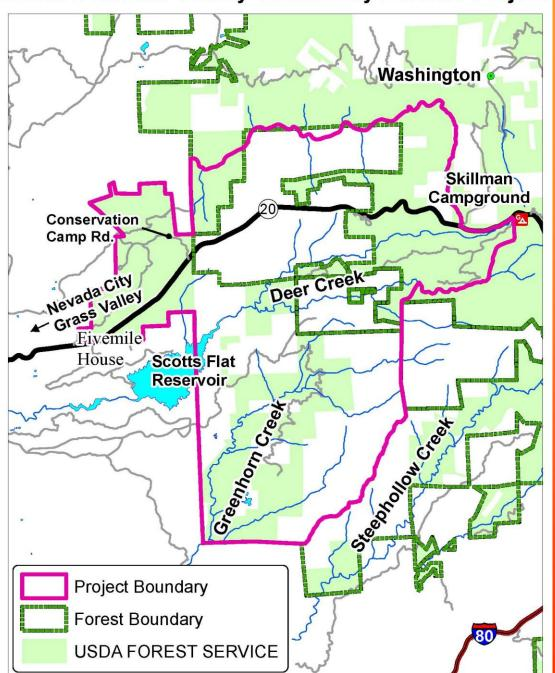








#### Western Nevada County Community Defense Project







### **Types of Treatment / Scale**








### **Desired Condition**







## ANGORA FIRE 2007

Avoid this ->


Manage fuels for this →



Area of Transect 1: no treatment



Area of Transect 2: treated for fuels 1996-2005





## Fire Safe Council is here to help YOU!

- Defensible Space Advisory Visit
- Emergency Preparedness
- Drive by Chipping Service
- Special Needs Assistance Program
- Weed Wrench Loans
- Firewise Communities
- Community Defense Projects



# Taking Responsibility = Firewise Success



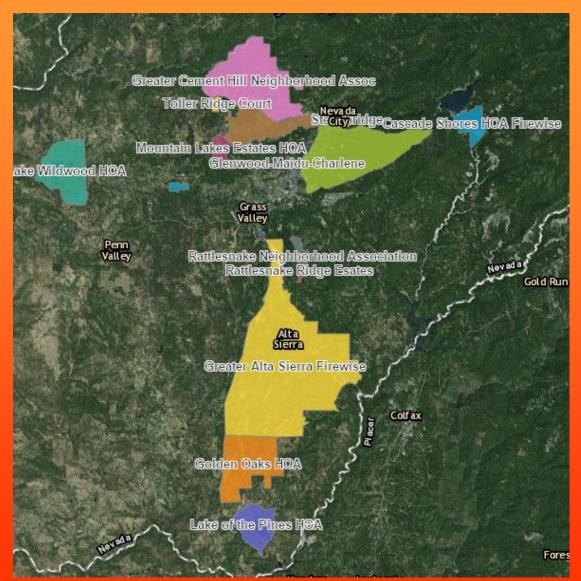




There are 17 Firewise Communities in Nevada County covering over



# Firewise is spreading like a Rx burn!



There is a total of 40,207 acres in NFPA certified Firewise Communities in Nevada County!

4 more are in process and 11 are on a waiting list.

Nevada County has more Firewise Communities than any other county in California!





#### **Thanks to Core Team!**

Gretchen Bennitt, NSAQMD

Jeff Bodde, Caltrans

Bill Boyl, Homeowner

Mike Cherry, Tahoe National Forest

Chip Close, Nevada Irrigation District

Tina Costella, Botanist

Vic Ferrera, Nevada County OES

Brian Foss, Nev. Co. Planning Director

Sean Griffis, Cal Fire

Bill Houdyschell, RPF/Tahoe-Donner HOA

Jason Jackson, NRCS

Warren Knox, FSCNC

Jerry Martinez, BLM

Brian Mulhollen, BLM

Rob Paulus, FSCNC

Christopher Ruff, Tahoe National Forest

Eric Sweet, Sierra Pacific Industries

Donn Thane, Tahoe National Forest

Don Wagner, Nev. Co. Fire Chief's Assoc

Hank Weston, Nevada County Supervisor



#### For More Information

Fire Safe Council of Nevada County 139 East Main Street, Grass Valley PO Box 1112, Grass Valley, CA 95945 (530) 272-1122 • Fax (530) 272-3232

www.areyoufiresafe.com info@areyoufiresafe.com