

RESOLUTION No. 18-477

OF THE BOARD OF SUPERVISORS OF THE COUNTY OF NEVADA

RESOLUTION AUTHORIZING THE RELEASE AND QUITCLAIM OF REAL PROPERTY ON STATE HIGHWAY 174 (COLFAX HIGHWAY) TO THE STATE OF CALIFORNIA, DEPARTMENT OF TRANSPORTATION, APN 012-250-038 (4/5 AFFIRMATIVE VOTE REQUIRED)

WHEREAS, as part of the State of California, Department of Transportation's (Caltrans) State Route 174 Safety Improvement Project, Caltrans has reviewed right of way documentation for State Highway 174 (Colfax Highway) from post mile 2.7 to post mile 4.6 and has identified real property owned by the County on and adjacent to the highway; and

WHEREAS, Caltrans requests that the County quitclaim the real property to Caltrans; and

WHEREAS, Pursuant to California Government Code § 25365, the Board of Supervisors may, by a four-fifths vote, grant, convey, quitclaim, assign, or otherwise transfer to the State, any real property, or interest therein belonging to the County; and notice was published at least a week prior to this action; and

WHEREAS, for this particular request involving Assessor Parcel Number's 012-250-038, "Parcel Map 81-47" recorded April 22, 1993 in Book 16 of Parcel Maps, Page 68, included an offer of dedication for right of way on and adjacent to State Highway 174 identified as Area "A" and described as "AREA "A" OFFER OF DEDICATION TO COUNTY OF NEVADA FOR ROAD IMPROVEMENTS DOC. # 83-09351", see attached Exhibit A; and

WHEREAS, per Document No. 83-09351, the County of Nevada accepted the offer of dedication for any and all public uses; and

WHEREAS, Caltrans has identified the "parcel" necessary for their project as 36963-1 and proposes to continue to use all of Area "A" per attached Exhibit B.

NOW, THEREFORE, BE IT HEREBY RESOLVED that the County of Nevada Board of Supervisors:

- 1. Declares that the above recitals are true and accurate.
- 2. Authorizes the Chairman of the Board of Supervisors to execute a quitclaim deed releasing and quitclaiming the above referenced offer of dedication to the State of California, Department of Transportation, attached as Exhibit C.

PASSED AND ADOPTED by the Board of Supervisors of the County of Nevada at a regular meeting of said Board, held on the <u>25th</u> day of <u>September</u>, <u>2018</u>, by the following vote of said Board:

Ayes: Noes:	Supervisors Heidi Hall, Edward Scofield, Dan Miller, Hank Weston and Richard Anderson None.
Absent:	None.
Abstain:	None.

ATTEST:

JULIE PATTERSON HUNTER Clerk of the Board of Supervisors

ontint

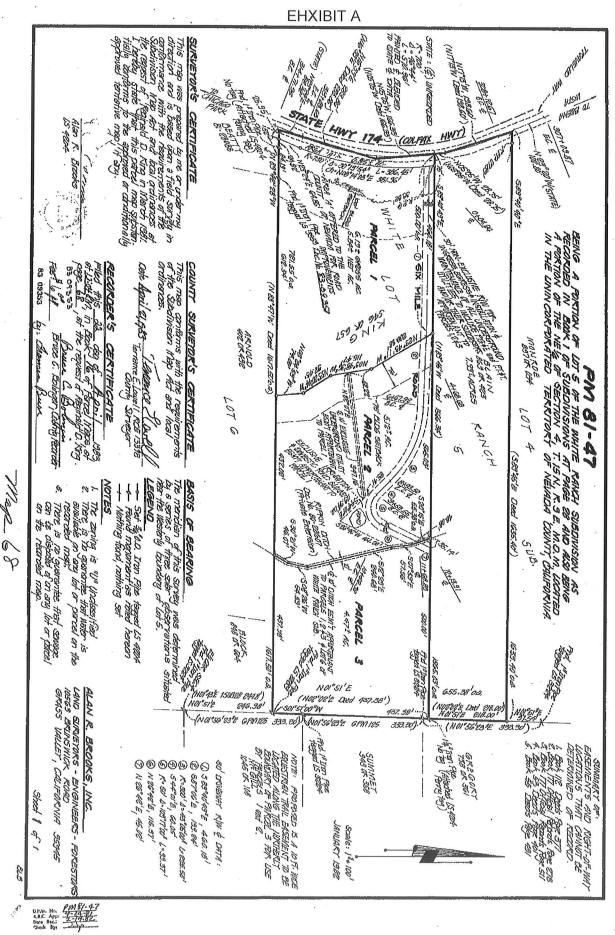
Edward Scofield, Chair

9/25/2018 cc:

DPW* AC* (HOLD)

11/02/2018 cc: DPW* AC* (1

DPW* AC* (Release)



1 111 . Nor 39

W,

83 00051 BECORDED AT MOUST OF

APR 22 1903 AT JUNIN PAST / 2010000 Pie HYVADA COUNTY, CAUPONIA Down 5.56 yr MECONINE 70/4

OFFER OF DEDICATION PM 81-47

NEVADA COUNTY

We, the undersigned, do hereby offer for dedication to the County of Nevada for public use those certain strips of land shown within the boundaries of the Parcel Map recorded in Book $\underline{16}$ of Parcel Maps at Page $\underline{68}$ and being more particularly described as follows:

 For ingress, egress, road construction and road maintenance purposes, together with any and all appurtenances thereto, including the right to trim and/or remove trees and vegetation, and the right to extend culverts and slopes, those certain strips of land shown and designated on the above-referenced Parcel Map as ______.

 For any and all public utility uses, including, but not limited to, overhead and/or underground conduits, cables, ditches and pipes, together with the right to trim and/or remove trees and vegetation, those certain strips of land shown and designated on the above-referenced Parcel Map as "Public Utility Easements"
(P.U.E.).

For any and all public uses, those certain strips of land shown and designated on the above-referenced Parcel Map as AREA "A". For the installation and maintenance of storm drain facilities on, under and across those strips of land shown on the abovereferenced Parcel Map as "Drainage Easements" (D.E.).

The offer provided for herein is a divisible offer as to each of the purposes set forth hereinabove, and the County may accept any and/or all of the portions of this offer, in any combination that it deems appropriate.

4.

the Carol King

्र सम्बद्ध संदर्भ संदर्भ संदर्भ

14

-

4.44

* 4

.

EHXIBIT A

NEVADA COUNTY 1 11. 40 83 09351 **2.63****. STATE OF CALIFORNIA, County of Treinda On <u>Marsh</u>, <u>(1)</u>, 1983, before me, the undersigned, solutary Public in and for said State, personally appeared <u>Regentite</u> Nation and <u>State</u> (1997), and the personally appeared <u>Regentite</u> Nation me on the basis of satisfactory evidence) to be the person whose name <u>(1)</u> subscribed to the within instrument and acknowledged to me that <u>Charge</u>euted QUAR S the same. 1 OFFICIAL STAL FRANCES GREEVER NOTARY PUBLIC-CALIFORNIA NOTARY PUBLIC-CALIFORNIA NOTARY PUBLIC-CALIFORNIA recurr Notap ۲۰۰۰۳ مربعین منبعین -GOLD COUNTRY BANK, a State Banking Association, as Beneficiary under Deed of Trust recorded November 22, 1978, Book 1000, Page 401, Official Records. 2. ----1.252 \sim CCC 00 BY: -----BY: 44 . STATE OF CALIFORNIA, County of <u>Nevada</u>, 1963, before me, the undersigned, a Notary Public. in and for said State, personally appeared <u>A.R. Proces</u>, known to me (or proved to me on the basis of satisfactory evidence) to be the <u>Vica</u> President, and <u>known</u> to me (or proved to me on the basis of satisfactory evidence) to be the <u>Secretary</u> of the Corporation that executed the within instrument on behalf of the Corporation that acknowledged to me that such Corporation executed the within instrument pursuant to its bylaws or a resolution of its Board of Directors. WITHESS by my hand and Official Seal. 11:27 XIVAL 2. 411 m 12

83 09351

of the

Date

END OF DOCUMENT

.....

inte Mi

CERTIFICATE PROCESSING OFFER OF DEDICATION

niuimi -·····

<u>щ</u>ер 1.

3255. (157 (157) (157)

1

D BIBC

FOR PARCEL MAP 81.47

The Director of the Department of Public Works, ss authorized by Resolution 76-34, hereby consents to the recording of the attached "Offer of Dedication" and, on behalf of the Board of Supervisors of Navada County, hereby takes the following actions

NEVADA COUNTY

Defers acceptance of items ______of the attached Offer of Dedication.

Ziowel Terrance E. Lowall, Director

Masley W. Zachary Deputy County Engineer R.C.E. 19284

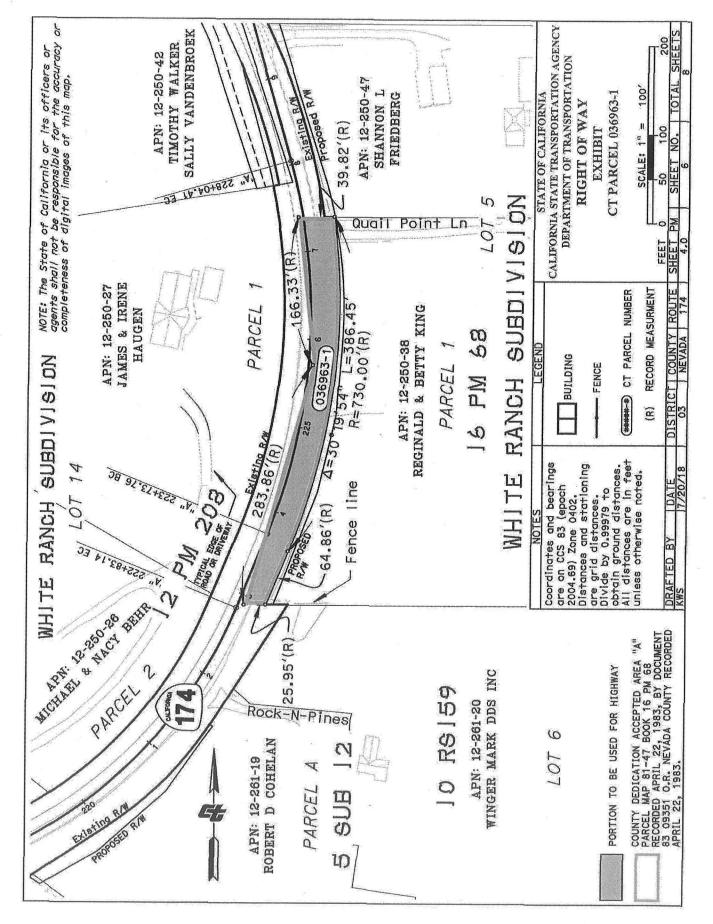


EXHIBIT B

RECORDING REQUEST BY AND WHEN RECORDED MAIL TO:

Nevada County Department of Public Works
950 Maidu Ave, Suite 170
Nevada City, CA 95959

Mail tax statements to the same address as above

Nevada County Recorder Gregory J. Diaz Document#: 20180020233 Tuesday October 16 2018, at 11:27:45 AM

Paid: \$0.00 Recorded By:KP

Space above this line for Recorder's Use

	District	County	Route	Postmile	Number
QUITCLAIM DEED	03	NEV	174	4.0	36963-1

County of Nevada, a municipal corporation organized and existing under and by virtue of the laws of the State of California, hereinafter called GRANTOR, hereby releases and quitclaims to the State of California, Department of Transportation, hereinafter called STATE, all that real property in the unincorporated portion of the County of Nevada, State of California, described as follows:

See Exhibit "A", attached.

Dated

Document Fee \$_0_; No Apparent Value or Common Area "No Fee Required" (Government Code Section 27383)

The undersigned grantor(s) declare(s): Documentary transfer tax is \$___0___ (__) computed on full value of property conveyed, or (__) computed on full value less value of liens and encumbrances remaining at time of sale County of Nevada

Title: Chair, Board of Supervisors

Name: Title:

This is to certify that the State of California, acting by and through the Department of Transportation (according to Section 27281 of the Government Code), accepts for public purposes the real property described in this deed and consents to its recordation.

LAURIE BERMAN Bv

irector of Transportation Attorney in

DOUGLAS BORTZ (Sënior Right of Way Agent Project Coordination, Estimating & Local Programs Branch, Mapysville

036961-1.docx

A .

ExhibitÁ

Number 36963–1

PARCEL 36963-1

All that real property situated in Section 4, Township 15 North, Range 9 East, M.D.M, in the unincorporated portion of Nevada County, State of California, being all that portion of State Highway 174 (Colfax Hwy) shown as "Area A" on Parcel Map No. 81-47 recorded April 22, 1983 in Book 16 of Parcel Maps, Page 68 and as accepted in Offer of Dedication for Parcel Map 81-47 to the County of Nevada recorded April 22, 1983 as Document No. 83-09351, Official Records of Nevada County.


End of Description

This real property description has been prepared by me, or under my direction, in conformance with the Professional Land Surveyors Act

Signature ofessional Land Surveyor

08-23-2018

Date



CALIFORNIA ALL-PURPOSE ACKNOWLEDGMENT

A notary public or other officer completing this certificate verifies only the identity of the individual who signed the document to which this certificate is attached, and not the truthfulness, accuracy, or validity of that document.

State of California County of <u>Nevada</u>)
On Oct. 15,2018 Date	before me, <u>Cindy Hunt</u> notary publics, Herefinsert Name and Title of the Officer
personally appeared	Edward C. Scofield Name(s) of Signer(s)

who proved to me on the basis of satisfactory evidence to be the person(s) whose name(s) is/are subscribed to the within instrument and acknowledged to me that he/she/they executed the same in his/her/their authorized capacity(ies), and that by his/her/their signature(s) on the instrument the person(s), or the entity upon behalf of which the person(s) acted, executed the instrument.



I certify under PENALTY OF PERJURY under the laws of the State of California that the foregoing paragraph is true and correct.

WITNESS my hand and official seal.

Signature

Place Notary Seal Above

OPTIONAL

Though this section is optional, completing this information can deter alteration of the document or fraudulent reattachment of this form to an unintended document.

Description of Attached Document Title or Type of Document: (Nitclaim Dee Number of Pages: <u>2</u> Signer(s) Other Than Na	1 # 36963-1 Document Date: 9/26/18 Imed Above: Douglas Bortz
Capacity(ies) Claimed by Signer(s)	-
Signer's Name: Corporate Officer — Title(s): Partner — Limited General Individual Attorney in Fact Trustee Guardian or Conservator Other Signer is Representing:	□ Partner — □ Limited □ General □ Individual □ Attorney in Fact □ Trustee □ Guardian or Conservator □ Other