

# OF THE BOARD OF SUPERVISORS OF THE COUNTY OF NEVADA

AUTHORIZATION TO PURCHASE RIGHT-OF-WAY, A UTILITY EASEMENT, AND A TEMPORARY CONSTRUCTION EASEMENT FOR \$6,600.00 FROM LONGS DRUG STORES CALIFORNIA L.L.C., SUCCESSOR BY CONVERSION OF LONGS DRUG STORES INC, FOR THE COMBIE ROAD WIDENING PROJECT – DISTRICT II

WHEREAS, the Combie Road Widening Project requires acquisition of right-of-way, a utility easement, and a temporary construction easement from Longs Drug Stores California, L.L.C., Inc. successor by conversion to Longs Drug Stores, Inc.; and

WHEREAS, the County of Nevada desires to widen and install roadway and pedestrian improvements along Combie Road from the intersection of Highway 49 approximately 1,400 feet east in the spring of 2019; and

WHEREAS, the acquisition of 523 square feet of in fee right-of-way, a 120 square foot utility easement and a 981 square-foot temporary construction easement, on property located at 10045 Combie Road, Nevada County, California (APN 57-260-18), has successfully been negotiated; and

WHEREAS, APN 57-260-18 has changed effective July, 2018, to APN 057-260-018-000 and future APN references may reflect the new APN 057-260-018-000; and


WHEREAS, the negotiated price of this easement is \$6,600.00, which reflects fair market value based on an appraisal done by Bender Rosenthal, Inc. on November 29, 2017; and

WHEREAS, the County will incur additional costs associated with this acquisition, including all escrow, recording and title insurance charges, if any; and

WHEREAS, sufficient budget is available in the Capital Improvement Program (CIP) budget 1114-30154-702-1000.

NOW, THEREFORE, BE IT HEREBY RESOLVED that the Nevada County Board of Supervisors:

- 1. Approves the agreement for the acquisition of 523 square feet of in fee right-of-way, 120 square feet of utility easement, and a 981 square-foot temporary construction easement, on property located at 10045 Combie Road, Nevada County, California (APN 057-260-018-000) from Longs Drug Stores California L.L.C, successor by conversion to Longs Drug Stores, Inc., in the amount of \$6,600.00, in substantially the form attached hereto, and the Chair of the Board of Supervisors is hereby authorized to execute the Purchase Agreement on behalf of the County.
- 2. Authorizes the payment of the County's share of closing costs, including all escrow, recording and title insurance charges, if any.
- 3. Authorizes the Director of the Department of Public Works to execute on behalf of the County any and all additional documents required to consummate this real property transaction, including the certificate of acceptance.



PASSED AND ADOPTED by the Board of Supervisors of the County of Nevada at a regular meeting of said Board, held on the <u>26th</u> day of <u>February</u>, <u>2019</u>, by the following vote of said Board:

Ayes:

Supervisors Dan Miller, Susan K. Hoek,

and Richard Anderson

Noes:

None.

Absent:

Supervisors Heidi Hall and Edward Scofield

Abstain:

None.

ATTEST:

JULIE PATTERSON HUNTER Clerk of the Board of Supervisors

Clerk of the Board of Supervisors

Richard Anderson, Chair

2/26/19 cc:

DPW\*

## COUNTY OF NEVADA PURCHASE AGREEMENT

THIS AGREEMENT is made and entered into this 7th day of February, 2019 by and between the COUNTY OF NEVADA, a Political Subdivision of the State of California, (hereinafter referred to as "COUNTY") and Longs Drug Stores California, L.L.C., a California limited liability company, successor by conversion of Longs Drug Stores, Inc, a California corporation, (hereinafter referred to as "GRANTOR"). This Agreement is made with reference to the following facts:

WHEREAS, COUNTY desires to purchase a Fee Interest, a permanent easement, and a Temporary Construction Easement ("TCE") across portions of GRANTOR'S property described as Assessor's Parcel Number 57-260-018, and GRANTOR is willing to convey to COUNTY, for the price and under the terms and conditions specified herein; a Fee Interest in a 523± square foot portion as described in the Grant Deed labeled Exhibit "A", and shown on legal description and map labeled Exhibit "B" and Exhibit "C", along with a 120± square foot Easement Deed with accompanying documents labeled Exhibit "D", along with a 981± square foot TCE labeled Exhibit "E" with attached legal description and map labeled Exhibit "F" and Exhibit "G", all attached hereto and incorporated herein by this reference ("Property"), and

## NOW, THEREFORE, THE PARTIES AGREE AS FOLLOWS:

In consideration of the terms and conditions set forth in this Agreement, GRANTOR shall deposit in an escrow designated by the COUNTY, Grant Deed and an Easement Deed both suitable for recordation and conveying from GRANTOR to COUNTY, rights to the Property in the form set forth in the attached documents. The TCE will not be recorded.

#### 1. Entire Contract

The parties have herein set forth the whole of their agreement. The performance of this Agreement constitutes the entire consideration for the Grant Deed, Easement Deed and TCE and shall relieve COUNTY of all further obligations or claims on this account or on account of the location, grade, construction or operation of the proposed public improvement.

#### **ATTACHMENTS**

Designate all required and included attachments:	Req'd	Not Req'd
Exhibit A: Grant Deed	X	Monotonical
Exhibit B: Legal Description	X	
Exhibit C: Map	X	Annual Control of the
Exhibit D: Easement Deed with exhibits	X	(
Exhibit E: TCE	X	
Exhibit F: Legal Description	X	
Exhibit G: Map	X	V

#### 2. COUNTY shall

- A. Pay the sum of SIX THOUSAND SIX HUNDRED DOLLARS (\$6,600.00) for the Property, and any improvements thereon, to the following title company: Fidelity National Title Company for the account of the GRANTOR, conditioned upon the Property vesting in COUNTY free and clear of all liens, leases, encumbrances, (recorded or unrecorded), assessments and taxes under Escrow Number 01000840-010-PA. Clearing of any title exceptions not acceptable to COUNTY is the responsibility of GRANTOR.
- B. Pay all escrow, recording and title insurance charges, if any, incurred in this transaction.
- C. Have the authority related to the parcel being purchased, to deduct and pay from the amount shown in Clause 2A above any amount necessary to satisfy any liens, bond demands and delinquent taxes due in any year except the year in which this escrow closes, together with penalties and interest thereon, and/or delinquent and unpaid non-delinquent assessments, which may have become a lien at the close of escrow. Current taxes, if unpaid, shall be segregated and prorated as of the close of escrow and paid from the amount shown in Clause 2A above. Close of escrow for this transaction shall be contingent upon the title company receiving deeds of reconveyance from any deed of trust or mortgage holder trustees and beneficiaries.
- D. Taxes for the tax year in which escrow closes shall be cleared and paid in the manner required by Section 5086 of the Revenue and Taxation Code, if unpaid at the at the close of escrow.
- E. Relocate CVS illuminated monument sign situated along the entrance to property at right of engineer's station 3+60± to a location on GRANTOR'S remainder property under Construction Contract Work (CCW) performed by COUNTY'S contractor.

#### 3. Escrow Instructions

GRANTOR hereby authorizes COUNTY to file escrow instructions, in accordance with this Agreement on behalf of both parties.

## 4. Hazardous Waste

The acquisition price for the Property reflects the fair market value of the Property without the presence of contamination. If the Property being acquired is found to be contaminated by the presence of hazardous waste which requires mitigation under Federal or State law, the COUNTY may in its sole discretion elect to recover its clean-up costs from those who caused or contributed to the contamination or to terminate this Agreement immediately without further obligation to GRANTOR. GRANTOR shall further indemnify, defend, save and hold harmless the COUNTY from any and all claims, costs and liability, including reasonable attorney's fees, for any damage, injury or death to persons or property arising directly or indirectly from or connected with the existence of toxic or hazardous material

on the Property, save and except claims, costs or litigation arising through the sole willful misconduct of the County, its agents or employees.

GRANTOR further agrees as part of the consideration granted herein that GRANTOR will not, during any occupancy before or after the close of escrow, use, generate, manufacture, store, dump, bury, leak or dispose of any flammable, explosive or radioactive material, toxic substance, hazardous waste, hazardous material, hazardous substance, or the equivalent on the Property, as those terms may now or in the future be defined by common practice or by any federal, state or local statute, ordinance or regulation or any governmental body or agency (hereinafter "Hazardous Substance"). In such event GRANTOR will, at its sole expense, remove, cleanup or otherwise mitigate such problem, and will further release and indemnify COUNTY from any and all liability arising from such problem.

# 5. Right of Possession and Use

It is agreed and confirmed by the parties hereto that, notwithstanding the other provisions in this Agreement, the right of possession and use of the subject property by COUNTY and/or its designees or assignees shall commence upon the deposit of the purchase price into escrow. Additionally, the amount shown in Clause 2A herein includes, but is not limited to, full payment for such possession and use, including interest and damages if any, from said date.

## 6. Binding on Successors and Assigns

This Agreement shall be binding on and inure to the benefit of the respective heirs, successors and assigns of the parties to this Agreement.

## 7. No Leases

GRANTOR warrants that there are no oral or written leases on that portion of the Property that is the subject of this conveyance, and GRANTOR further agrees to hold COUNTY harmless and reimburse COUNTY for any and all of its losses and expenses occasioned by reason of any lease of said Property held by any tenant of GRANTOR for a period exceeding one month.

#### 8. Quitclaim Deeds

If any lessee interests are identified in Paragraph seven (7) herein, as a condition precedent to approval of this Agreement by the County Executive Officer for the County of Nevada, Quitclaim Deeds or similar releases sufficient to clear any possessory rights from the subject Property will be required. GRANTOR agrees to secure said Quitclaim Deeds or releases. Close of escrow shall be contingent upon the title company receiving said Quitclaim Deeds or releases, if required by COUNTY.

#### 9. Release of All Claims

GRANTOR hereby acknowledges and agrees that the receipt and acceptance by GRANTOR for the payment set forth in Clause 2(A and D) of this Agreement constitutes full and complete satisfaction of all claims, cost, expenses including relocation expenses, demands, damages, compensation for acquisition of property as described herein,

severance damages, loss of business goodwill, interest, litigation expenses, and attorney fees, and all claims, whether asserted or alleged by GRANTOR or not, for other losses or damages recognized under law which GRANTOR could assert or allege against the COUNTY, as a result of the COUNTY's acquisition of the Property described herein, including but not limited to relocation expenses and/or benefits pursuant to existing Federal and/or HCD guidelines or any other law, regulation, or guideline. GRANTOR hereby waives and releases all rights, claims, costs, expenses, demands, damages or causes of action the GRANTOR has or may have in the future against the County of Nevada as a result of or arising out of the COUNTY's acquisition of the Property as described herein. In furtherance of the intentions set forth herein, GRANTOR acknowledges that it is familiar with Section 1542 of the Civil Code of the State of California, which provides:

"A general release does not extend to claims which the creditor does not know or suspect to exist in his favor at the time of executing the release, which if known by him must have materially affected his settlement with the debtor."

GRANTOR hereby waives and relinquishes any right or benefit which it has or may have under Section 1542 of the Civil Code of the State of California or any similar provision of statutory or non-statutory law of any other applicable jurisdiction to the full extent that it may lawfully waive all such rights and benefits pertaining to the subject matter of this Paragraph 10.

## 10. Approval of County

GRANTOR understands that this Agreement is subject to approval by the Board of Supervisors of the County of Nevada, and this Agreement shall have no force or effect unless and until such approval has been obtained.

## 11. Warranties

- A. GRANTOR and the signatories represent and warrant that the signatories to this Agreement are authorized to enter into this Agreement to convey real property and that no other authorizations are required to implement this Agreement on behalf of GRANTOR.
- B. GRANTOR represents that it will have at time of escrow the power to sell, transfer and convey all right, title and interest in the Property to COUNTY save and except for COUNTY approved exceptions. GRANTOR further represents that to the best of its current knowledge, the Property is not subject to any litigation proceedings, or investigation and contains no easements or interests of other parties which, if revealed or known, might materially affect the obligations or intentions of either party with respect to the objects of this Agreement. GRANTOR further represents that there are no contracts, agreements or understandings with other parties concerning the Property that GRANTOR has not disclosed in writing to COUNTY.
- C. GRANTOR warrants that it shall not allow any liens, encumbrances, assessments, easements, leases or taxes to accrue on the Property during the pending of its transfer to the COUNTY except as provided in this Agreement, nor shall GRANTOR attempt to resell the Property to any other person or entity whatsoever during the pending of its sale to the COUNTY.

D. The parties warrant that they are not represented by any real estate agents or brokers in this transaction, and that there are no commissions due as a result of its completion.

## 12. Notices

All notices pertaining to this Agreement shall be in writing delivered to the parties hereto by facsimile transmission, personally by hand, by courier service or express mail, or by first-class mail postage prepaid, to the addresses set forth below. All notices shall be deemed given or delivered (a) if sent by mail, when deposited in the mail, first-class postage prepaid, addressed to the party to be notified, (b) if delivered by hand, courier service or express mail, when delivered, or (c) if transmitted by facsimile, when transmitted. The parties may, by notice as provided above, designate a different address to which notice shall be given.

#### TO GRANTOR:

Long Drug Stores California, L.L.C. One CVS Drive, Mail Code 1105 Woonsocket, RI 02895 Attn: CVS Store #3947

#### TO COUNTY OF NEVADA:

Director of Public Works 950 Maidu Avenue Nevada City, CA 95959

## 13. Entire Agreement

This Agreement constitutes the Entire Agreement between GRANTOR and the COUNTY pertaining to the subject matter contained herein and supersedes all prior and contemporaneous agreements, representations and understandings. No supplement, modification or amendment of this Agreement shall be binding unless executed in writing by all of the parties hereto. No waiver of any of the provisions of this Agreement shall be deemed or shall constitute a waiver of any other provision, whether or not similar, nor shall any waiver constitute a continuing waiver. No waiver shall be binding unless executed in writing by the party making the waiver.

#### 14. Time of the Essence

Time is of the essence in this Agreement. In the event that any date specified in this Agreement falls on a Saturday, Sunday or public holiday, such date shall be deemed to be the succeeding day on which the public agency and major banks are open for business.

#### 15. Governing Law

This Agreement shall be governed by and construed in accordance with the laws of the State of California.

#### 16. Venue

An action at equity or law arising out of the subject matter of this Agreement shall be filed and tried in the County of Nevada, State of California.

#### 17. Headings

The captions to the paragraphs of this Agreement are inserted for convenience only and shall not affect the intent of this Agreement.

## 18. Language Construction

The language of each and all paragraphs, terms and/or provisions of this Agreement, shall, in all cases and for any and all purposes, and in any way and all circumstances whatsoever, be construed as a whole, according to its fair meaning, and not for or against any party hereto and with no regard whatsoever to the identity or status of any person or persons who drafted all or any portion of this Agreement.

#### 19. Exercise of Discretion

Where the terms of this Agreement require approval or the exercise of discretion by GRANTOR or by the COUNTY, discretion shall not be exercised in an unreasonable, arbitrary, or capricious manner.

## 20. Specific Performance

In the event of a breach of this Agreement by GRANTOR, COUNTY shall be entitled to pursue any and all remedies available to it against GRANTOR, including, without limitation, claims for all damages attributable to GRANTOR'S breach, and specific performance of this Agreement.

SIGNATURE PAGE TO FOLLOW

execution of this A	WHEREOF, the COUNTY OF NEVADA, a public entity, has described a publicate by its County Executive Officer of the Corner EEB, 2019, and GRANTOR has caused this instrument to	unty of Nevada on
GRANTOR:	Longs Drug Stores California, L.L.C., successor by conversi Drug Stores, Inc.	on to Longs
Ву:	Cheryl A. Green Assistant Secretary	2/7/19
COUNTY OF I	NEVADA, a Political Subdivision of the State of California	
By:	Chairman Nevada County Board of Supervisors	2/26/2019 Date
APPROVED A By:	Rhetta VanderPloeg Deputy County Counsel	2/21/19 Date

NO OBLIGATION OTHER THAN SET FORTH HEREIN WILL BE RECOGNIZED

#### **EXHIBIT A**

WHEN RECORDED RETURN TO: Nevada County Department of Public Works 950 Maidu Avenue Nevada City, CA 95959

NO FEE DOCUMENT Per Government Code 6103

R&T 11922; Government agency acquiring title

Project: Higgins Corner at SR-49

**GRANT DEED APN: 57-260-18** 

FOR VALUABLE CONSIDERATION, receipt of which is hereby acknowledged, Longs Drug Stores California, L.L.C., successor by conversion to Longs Drug Stores, Inc., GRANTS to the County of Nevada, a Political Subdivision of the State of California, a Fee Interest upon, over and across that certain real property, or interest therein, in the State of California, unincorporated area of the County of Nevada, and described in Exhibits "B" and "C" attached hereto and made a part hereof.

#### **EXHIBIT B**

A PORTION OF THE SOUTHEAST 1/4 OF THE SOUTHWEST 1/4 OF SECTION 21, TOWNSHIP 14 NORTH, RANGE 8 EAST, M.D.B.& M., IN THE UNINCORPORATED TERRITORY OF NEVADA COUNTY, STATE OF CALIFORNIA; BEING A PORTION OF PARCEL 5, AS SHOWN ON THE PARCEL MAP RECORDED ON APRIL 1, 2002, BOOK 19 OF MAPS AT PAGE 88 OF OFFICIAL RECORDS, NEVADA COUNTY, MORE PARTICULARLY DESCRIBED AS FOLLOWS:

BEGINNING AT THE NORTHWESTERLY CORNER OF SAID PARCEL 5; THENCE ALONG THE NORTHERLY LINE OF SAID PARCEL 5, SAID NORTHERLY LINE ALSO BEING THE SOUTHERLY RIGHT OF WAY LINE OF COMBIE ROAD, NORTHEASTERLY ALONG THE ARC OF A CURVE TO THE LEFT, HAVING A RADIAL BEARING OF N20\*32'36'W, A LENGTH OF 50.14 FEET, A RADIUS OF 480.00 FEET, AND A CENTRAL ANGLE OF 05\*59'06"; THENCE LEAVING SAID NORTHERLY LINE S32\*21'18"W, 25.01 FEET; THENCE S69\*02'04"W, 30.49 FEET, MORE OR LESS, TO THE WESTERLY LINE OF SAID PARCEL 5 THENCE ALONG SAID WESTERLY LINE N18\*46'49"W, 12.70 FEET TO THE POINT OF BEGINNING.

CONTAINING A TOTAL OF 523 SQUARE FEET, MORE OR LESS.

BEARINGS ARE BASED ON THE CALIFORNIA COORDINATE SYSTEM OF 1983 (CCS83), ZONE 2. EPOCH DATE OF 1991.35.

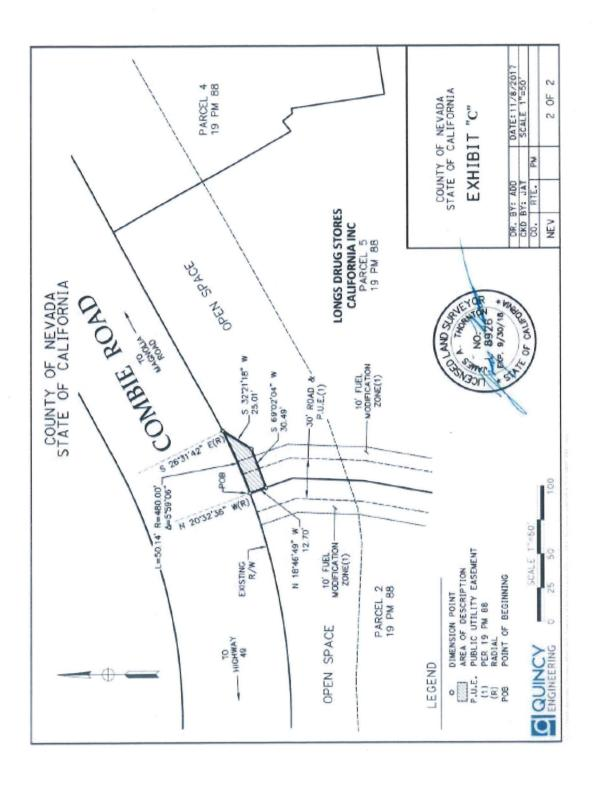
THIS DESCRIPTION WAS PREPARED UNDER MY DIRECTION IN CONFORMANCE WITH SECTION 8726 OF THE BUSINESS AND PROFESSIONS CODE OF THE STATE OF CALIFORNIA.

DIP. 9/30/18

EXHIBIT "B" BEING PAGE 2 OF 2 IS HEREIN MADE PART OF THIS DESCRIPTION.

JAMES A. THORNTON PLS L8926 DATE

PAGE 1 OF 2



Distribution Easement (Rev.11/15)
RECORDING REQUESTED BY AND RETURN TO:

PACIFIC GAS AND ELECTRIC COMPANY
Land Management Office
245 Market Street, N10A, Room 1015
P.O. Box 770000
San Francisco, CA 94177

Location: City/Uninc\_
Recording Fee \$\_\_\_\_
Document Transfer Tax \$\_\_\_\_
[] This is a conveyance where the consideration and Value is less than \$100.00 (R&T 11911).

[] Computed on Full Value of Property Conveyed, or
[] Computed on Full Value Less Liens
& Encumbrances Remaining at Time of Sale

(SPACE ABOVE FOR RECORDER'S USE ONLY)

LD#2114-08-0933

Signature of declarant or agent determining tax

EASEMENT DEED

PM 31144652

LONGS DRUG STORES CALIFORNIA, LLC, a California limited liability company, successor by conversion to LONGS DRUG STORES CALIFORNIA, INC, a California corporation,

hereinafter called Grantor, hereby grants to PACIFIC GAS AND ELECTRIC COMPANY, a California corporation, PACIFIC BELL TELEPHONE COMPANY, a California Corporation, dba AT&T California ("AT&T"), hereinafter collectively called Grantee, the right from time to time to construct, reconstruct, install, inspect, maintain, replace, remove, and use facilities of the type hereinafter specified, together with a right of way therefor, within the easement area as hereinafter set forth, and also ingress thereto and egress therefrom, over and across the lands of Grantor situate in the County of Nevada. State of California, described as follows:

(APN 57-260-18)

Parcels 3 and 5 as shown upon the Parcel Map filed for record April 1, 2002 in Book 19 of Parcel Maps at page 88, Nevada County Records.

Said facilities and easement area are described as follows:

Such underground conduits, pipes, manholes, service boxes, wires, cables, and electrical conductors; aboveground marker posts, risers, and service pedestals; underground and aboveground switches, fuses, terminals, and transformers with associated concrete pads; and fixtures and appurtenances necessary to any and all thereof, as Grantee deems necessary for the distribution of electric energy and communication purposes located within the strip of land outlined by heavy dashed lines on the print of Grantee's Drawing Exhibit "A," Sheets 1 and 2 of 2 attached hereto and made a part hereof.

The foregoing description is based on surveys made by Grantee in February 2016. The basis of bearings used is based on the tie from the south quarter corner of Section 21, monumented by a found 2 inch diameter aluminum cap in asphalt marked "LS 4728" to the found ¾ inch iron pipe with cap marked "LS 3959," as shown on the Record of Survey filed for record August 11, 2009 in Book 14 of Surveys at page 103, Nevada County Records, which course according to said Record of Survey has a bearing of South 53°24'26" East and a distance of 405.21 feet. PARCEL MAP NO. PM 99-002, filed

(continued)

Distribution Easement Rev. (11/15)

for record April 1, 2002 in Book 19 of Parcel Maps at page 88 was rotated 0°33'23" counter clockwise from N61°47'04"E along Combie Rd. to N61°13'41"E to align with said Record of Survey.

Grantor further grants to Grantee the right, from time to time, to trim or to cut down any and all trees and brush now or hereafter within said easement area, and shall have the further right, from time to time, to trim and cut down trees and brush along each side of said easement area which now or hereafter in the opinion of Grantee may interfere with or be a hazard to the facilities installed hereunder, or as Grantee deems necessary to comply with applicable state or federal regulations.

Grantor shall not erect or construct any building or other structure or drill or operate any well within said easement area.

The legal description herein, or the map attached hereto, defining the location of this utility distribution easement, was prepared by Grantee pursuant to Section 8730 (c) of the Business and Professions Code.

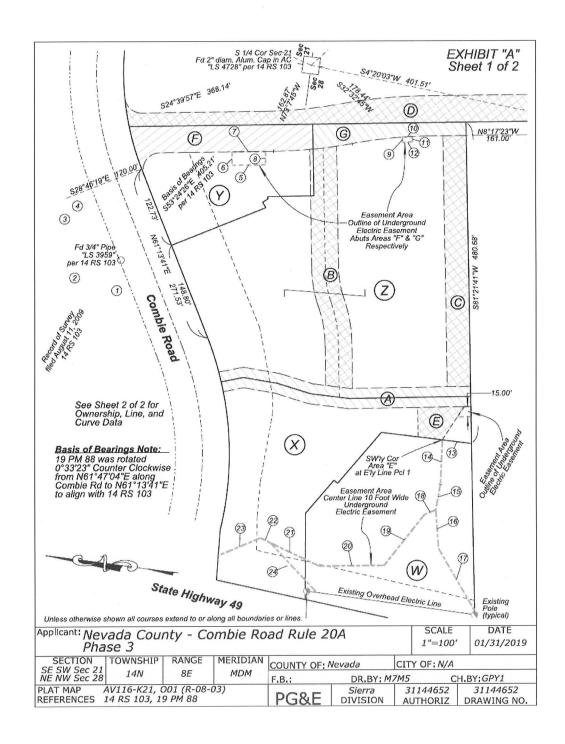
(continued)

Distribution Easement Rev. (11/15)

Prepared By: M7M5 Checked By: GPY1

Attach to LD 2114-08-0933 The Area and Division: Area 6, Sierra Division Land Service Office: Auburn Operating Department: Electric Distribution USGS location: M.D.M., T.14N. R.8E., Sec. 21, SE 1/4 of SW 1/4, and Sec. 28, NE 1/4 of NW 1/4 FERC License Number(s): N/A PG&E Drawing Number(s): 31144652 UNIFIED MAP GRID NO.: AV116-K21 & O01 (PLAT NO.: R-08-03) LD of any affected documents: N/A LD of any Cross-referenced documents: N/A TYPE OF INTEREST: 04, 06 and 43 SBE Parcel Number: N/A (For Quitelaims, % being quitelaimed): N/A PM # with Operation #: PM 31144652 Op 0070 JCN: N/A County: Nevada Utility Notice Numbers: N/A 851 Approval Application No. N/A Decision N/A

(continued)



(continued)

# EXHIBIT "A" Sheet 2 of 2

					Course Tal			
			Course #	Bearing N77°15'26"W	Distance 93.64'	Delta	Radius	Length
	Ownership Data		2	S61°13'41"W	141.60'			
	•		3	N57°44'12"W	22.86'	***	***	***
(W)	OWNER: AMERICAN PETROLEUM, LLC		5	S61°13'41"W N 8°17'23"W	33.53' 50.00'		***	***
	Deed dated August 23, 2007 O.R. Series No. 2007-0027345		6	N81°42'37"E	20.00'			
			7	S 8°17'23"E	50.00'	***	***	prior .
	Parcel 1 Parcel Map		8	S81°42'37"W	20.00'			
	filed April 1, 2002 19 PM 88		10	N78°50'38"E S11°09'22"E	8.00° 15.00°	1°15′18"	684.75'	15,00
			11	S78°50'38"W	8.00'	1 10 10	204.70	10100
	APN 57-260-01		12	N11°09'22"W	15.00'			
			13	N 0°33'23"W	44.09'		***	
	OWNER:		14	S84°59'34"W N86°57'56"W	65.84' 38.72'			-
(X)	CONKEY-TROLIO, LLC		16	S78°19'17"W	57.33'			
	CONKEY-TROLIO, LLC Deed dated April 10, 2006 O.R. Series No. 2006-0012169		17	S52°13'17"W	107'±	***		-
	Parcel 2		18	N30°34'05"W	18.14'			-
	Parcel Man		19	N59°12'12"W N 8°06'48"W	96.49' 97.14'			
	filed April 1, 2002 19 PM 88	_	21	N18°06'49"E	80.69'	Nex	***	
			22	N18°06'49"E	15.78'			
	APN 57-260-02		23 24	N30°09'30"W S39°29'19"W	68'± 102'±			
	Parcel 4 Parcel Map filed April 1, 2002 19 PM 88							
	19 PM 88 APN 57-260-04		(A), (B	), ((), ((), (	Ē), (F), (G	)		
	AFN 37-200-04		Indicate	es areas dedie Purposes by th	cated and a	ccepted fo		M 88
$\mathbb{Z}$	OWNER: LONGS DRUG STORES CALIFO. formerly known as LONGS DRU Deed dated September 12, 2002 O.R. Series No. 2002-0053482	RNIA, LLC S STORES CALIF	ORNIA, INC					
	Parcels 3 & 5 Parcel Map filed April 1, 2002 19 PM 88							
	APN 57-260-18							
pllcant	Nevada County - 0 Phase 3	Combie Ro	oad Ru	le 20A		SCALE	200	TOTAL STREET
SECTI SE SW S SE NW S	Phase 3 ON   TOWNSHIP   RANGE			OF: Nevada	CI7	1"=10 Y OF: N//	0' 01	DATE /31/20

County of Nevada 950 Maidu Nevada City, CA 95555 Public Works Department PLEASE DO NOT RECORD

TCE 5726018

## TEMPORARY CONSTRUCTION EASEMENT APN 57-260-18

For valuable consideration receipt of hereby acknowledged, Longs Drug Stores California, L.L.C., successor by conversion to Longs Drug Stores, Inc. ("GRANTOR"), hereby GRANTS to the County of Nevada, a Political Subdivision of the State of California ('GRANTEE"), a Temporary Construction Easement ("TCE") over, upon and across all that real property in the unincorporated area of the County of Nevada, State of California, situated at 10045 Combie Road (APN 57-260-18) as delineated on Exhibit "F" and "G" attached hereto and made a part hereof (the "Easement Area").

- (a) This TCE shall be for the purpose of construction activities related to the GRANTEE'S Combie Road Highway 49 Improvement Project including, but not limited to, and use for ingress and egress, road and sidewalk construction areas, and all other activities whatsoever in nature incidental to the construction of the specified project.
- (b) GRANTEE will not construct or maintain any walls, fences, barriers, buildings or structures of any nature on the Easement Area or any portion thereof. In no event shall Grantee or any of its employees, agents, representatives, contractors, subcontractors, consultants or invitees, bring or store any hazardous materials, construction debris or any other materials on the Easement Area or any portion thereof.
- (c) GRANTOR, and its respective successors, assigns, employees, contractors, subcontractors, and invitees, shall have the right to make any use of the Easement Area, whether on, above or below its surface, for any lawful purpose, except that any structure or use shall not interfere in any manner with GRANTEE's exercise of its temporary easement rights hereunder.
- (d) GRANTEE shall, at its sole cost and expense, restore any portion of the Easement Area that is disturbed or altered in connection with the Work.
- (e) GRANTEE shall provide GRANTOR with not less than seven (7) business days' prior written notice of the commencement of the Work at the following address:

#### **EXHIBIT F**

Longs Drug Stores California, L.L.C. c/o CVS Health Corporation One CVS Drive, MC 1105 Woonsocket, RI 02895 Attention: Property Administration, CVS Store No. 3947

- (f) In performing the Work within the Easement Area, GRANTEE shall not (i) cause any disruption to the business operations being conducted by GRANTOR on GRANTOR's Property; (ii) will not encroach along all areas of GRANTOR's Property at the same time; (iii) cause interference with vehicular and pedestrian ingress, egress and access to and from GRANTOR's Property, and/or with the use of any drive-through facilities located on GRANTOR's Property; (iii) cause interference with truck access and/or deliveries to GRANTOR's Property; or (iv) cause interruption of any utilities which service GRANTOR's Property. GRANTEE further agrees that it shall not park equipment, vehicles or trucks on GRANTOR's Property or within the Easement Area.
- (g) GRANTEE acknowledges and agrees that GRANTEE and its employees, agents, contractors, subcontractors, engineers, representatives, consultants or any other party for whom GRANTEE is responsible will exercise its rights under the Easement at GRANTEE's risk. GRANTOR assumes no risk, liability, responsibility or duty of care as to GRANTEE, its employees, agents, contractors, subcontractors, engineers, representatives, consultants or any other party for whom GRANTEE is responsible hereunder.

This TCE shall become effective January 31, 2019 and shall terminate either upon GRANTOR receiving written notification of the completion of construction of that portion of the project or no later than December 31, 2020.

Dated:, 2	2019
Longs Drug Stores Californ Inc.	ia, L.L.C., successor by conversion to Longs Drug Stores,
Ву:	Cheryl A. Green
	Assistant Secretary

#### **EXHIBIT F**

#### TEMPORARY CONSTRUCTION EASEMENT

A PORTION OF THE SOUTHEAST 1/4 OF THE SOUTHWEST 1/4 OF SECTION 21, TOWNSHIP 14 NORTH, RANGE 8 EAST, M.D.B.& M., IN THE UNINCORPORATED TERRITORY OF NEVADA COUNTY, STATE OF CALIFORNIA; BEING A PORTION OF PARCEL 5, AS SHOWN ON THE PARCEL MAP RECORDED ON APRIL 1, 2002, BOOK 19 OF MAPS AT PAGE 88 OF OFFICIAL RECORDS, NEVADA COUNTY, MORE PARTICULARLY DESCRIBED AS FOLLOWS:

COMMENCING AT THE NORTHWESTERLY CORNER OF SAID PARCEL 5; THENCE ALONG THE NORTHERLY LINE OF SAID PARCEL 5, SAID NORTHERLY LINE ALSO BEING THE SOUTHERLY RIGHT OF WAY LINE OF COMBIE ROAD, NORTHEASTERLY ALONG THE ARC OF A CURVE TO THE LEFT, HAVING A RADIAL BEARING OF N20°32'36"W, A LENGTH OF 50.14, A RADIUS OF 480.00 FEET, AND A CENTRAL ANGLE OF 05°59'08" TO THE TRUE POINT OF BEGINNING, THENCE ALONG SAID NORTHERLY LINE THE NEXT TWO COURSES:

NORTHEASTERLY ALONG THE ARC OF A CURVE TO THE LEFT, HAVING A RADIAL BEARING OF N26°31'42"W, A LENGTH OF 18.68 FEET, A RADIUS OF 480.00 FEET, AND A CENTRAL ANGLE OF 02°13'45"; THENCE N61°14'33"E, 13.15 FEET;

THENCE LEAVING SAID NORTHERLY LINE S32°21'18"W, 49.83 FEET; THENCE S69°02'04"W, 42.57 FEET, MORE OR LESS, TO THE WESTERLY LINE OF SAID PARCEL 5; THENCE ALONG SAID WESTERLY LINE N18°46'49"W, 10.88 FEET; THENCE LEAVING SAID WESTERLY LINE N69°02'04"E, 30.49 FEET; THENCE N32°21'18"E, 25.01 FEET TO THE TRUE POINT OF BEGINNING.

CONTAINING A TOTAL OF 981 SQUARE FEET, MORE OR LESS.

BEARINGS ARE BASED ON THE CALIFORNIA COORDINATE SYSTEM OF 1983 (CCS83), ZONE 2, EPOCH DATE OF 1991.35.

THIS DESCRIPTION WAS PREPARED UNDER MY DIRECTION IN CONFORMANCE WITH SECTION 8726 OF THE BUSINESS AND PROFESSIONS CODE OF THE STATE OF CALIFORNIA.

L 8926

EXP. 9/30/18

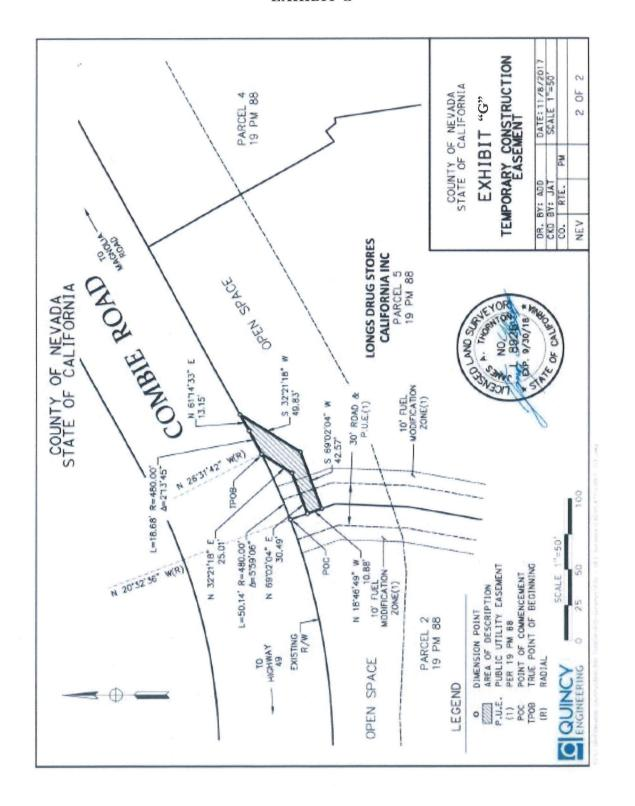
EXHIBIT "B" BEING PAGE 2 OF 2 IS HEREIN MADE PART OF THIS DESCRIPTION.

DATE

JAMES A. THORNTON

PLS L8926

PAGE 1 OF 2



WHEN RECORDED RETURN TO: Nevada County Department of Public Works 950 Maidu Avenue Nevada City, CA 95959

NO FEE DOCUMENT

Per Government Code 6103

R&T 11922; Government agency acquiring title

Project: Higgins Corner at SR-49

**GRANT DEED APN: 57-260-18** 

FOR VALUABLE CONSIDERATION, receipt of which is hereby acknowledged, Longs Drug Stores California, L.L.C., a California limited liability company, successor by conversion of Longs Drug Stores, Inc, a California corporation, GRANTS to the County of Nevada, a Political Subdivision of the State of California, a Fee Interest upon, over and across that certain real property, or interest therein, in the State of California, unincorporated area of the County of Nevada, and described in Exhibits "B" and "C" attached hereto and made a part hereof.

Dated: February 11, 2019

Longs Drug Stores California, L.L.C., a California limited liability company, successor by conversion of Longs Drug Stores, Inc, a California corporation

By:

Assistant Secretary

### **EXHIBIT B**

A PORTION OF THE SOUTHEAST 1/4 OF THE SOUTHWEST 1/4 OF SECTION 21, TOWNSHIP 14 NORTH, RANGE 8 EAST, M.D.B.& M., IN THE UNINCORPORATED TERRITORY OF NEVADA COUNTY, STATE OF CALIFORNIA; BEING A PORTION OF PARCEL 5, AS SHOWN ON THE PARCEL MAP RECORDED ON APRIL 1, 2002, BOOK 19 OF MAPS AT PAGE 88 OF OFFICIAL RECORDS, NEVADA COUNTY, MORE PARTICULARLY DESCRIBED AS FOLLOWS:

BEGINNING AT THE NORTHWESTERLY CORNER OF SAID PARCEL 5; THENCE ALONG THE NORTHERLY LINE OF SAID PARCEL 5, SAID NORTHERLY LINE ALSO BEING THE SOUTHERLY RIGHT OF WAY LINE OF COMBIE ROAD, NORTHEASTERLY ALONG THE ARC OF A CURVE TO THE LEFT, HAVING A RADIAL BEARING OF N20°32'36'W, A LENGTH OF 50.14 FEET, A RADIUS OF 480.00 FEET, AND A CENTRAL ANGLE OF 05°59'06'; THENCE LEAVING SAID NORTHERLY LINE S32°21'18'W, 25.01 FEET; THENCE S69°02'04'W, 30.49 FEET, MORE OR LESS, TO THE WESTERLY LINE OF SAID PARCEL 5 THENCE ALONG SAID WESTERLY LINE N18°46'49'W, 12.70 FEET TO THE POINT OF BEGINNING.

CONTAINING A TOTAL OF 523 SQUARE FEET, MORE OR LESS.

11/8/17

BEARINGS ARE BASED ON THE CALIFORNIA COORDINATE SYSTEM OF 1983 (CCSB3), ZONE 2, EPOCH DATE OF 1991.35.

THIS DESCRIPTION WAS PREPARED UNDER MY DIRECTION IN CONFORMANCE WITH SECTION 8726 OF THE BUSINESS AND PROFESSIONS CODE OF THE STATE OF CALIFORNIA.

L 8926

OF CALFOR

EXHIBIT "B" BEING PAGE 2 OF 2 IS HEREIN MADE PART OF THIS DESCRIPTION.

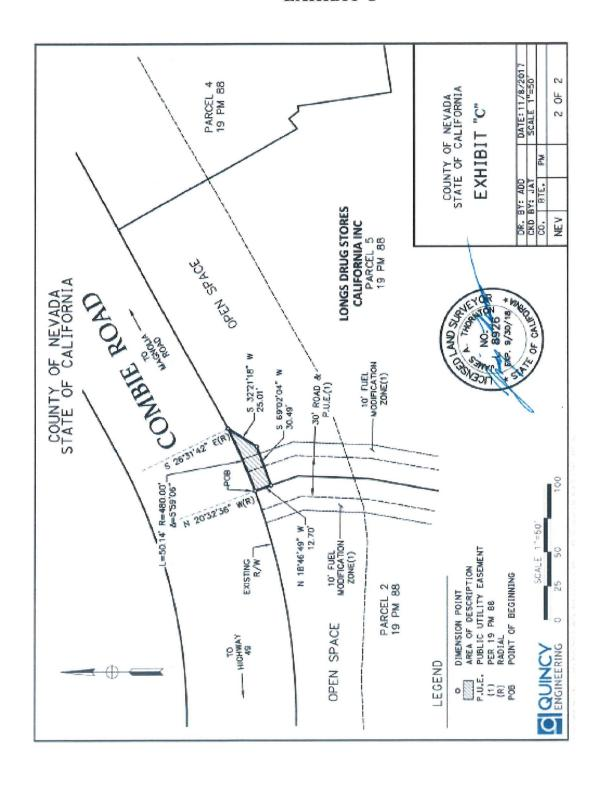
JAMES A. THORNTON

PLS L8926

DATE

PAGE 1 OF 2

# **EXHIBIT C**



# CALIFORNIA ALL-PURPOSE ACKNOWLEDGMENT

A notary public or other officer completing this certific document to which this certificate is attached, and not to	ate verifies only the identity of the individual who signed the the truthfulness, accuracy, or validity of that document.
State of California Rhode Is land	
County of Providence	
on February 11, 2019 before me. (	Gail L. Beaulieu
Date	Here Insert Name and Title of the Officer
personally appearedChery/	H. Green
Jordany appeared	Name(s) of Signer(s)
the first of the first terms and and and and	y evidence to be the person(s) whose name(s) is/are vledged to me that he/she/they executed the same in nis/her/their signature(s) on the instrument the person(s), cted, executed the instrument.
Mail L. Book	I certify under PENALTY OF PERJURY under the laws of the State of California that the foregoing paragraph is true and correct. Rhode 20 1000
subscribed to the within instrument and acknown is/her/their authorized capacity(ies), and that by hor the entity upon behalf of which the person(s) a	WITNESS my hand and official seal.
Sta Public	Signature Gallie Boaulalus
Rhode Island	Notary Public 28998
Rose To M	State of Rhode Island
Rhode Island	
Place Notary Seal Above	My Comm. Expires 06/27/2021
	PTIONAL TO A STATE OF THE PROPERTY OF THE PROP
	s information can deter alteration of the document or is form to an unintended document.
Description of Attached Document	5
Fitle or Type of Document: Number of Pages: Signer(s) Other The	Document Date:
	an Named Above.
Capacity(ies) Claimed by Signer(s)	Cinnada Namas
Signer's Name:	Signer's Name:
	□ Partner — □ Limited □ General
Partner — Climited General	
☐ Partner — ☐ Limited ☐ General ☐ Individual ☐ Attorney in Fact	

Distribution Easement (Rev.11/15)

RECORDING REQUESTED BY AND RETURN TO:

PACIFIC GAS AND ELECTRIC COMPANY

Land Management Office

245 Market Street, N10A, Room 1015

P.O. Box 770000

San Francisco, CA 94177

Location: City/Uninc\_\_\_\_\_

Recording Fee \$\_\_\_\_\_

Document Transfer Tax \$\_\_\_\_\_

[ ] This is a conveyance where the consideration and Value is less than \$100.00 (R&T 11911).

[ ] Computed on Full Value of Property Conveyed, or

(SPACE ABOVE FOR RECORDER'S USE ONLY)

# LD#2114-08-0933

[ ] Computed on Full Value Less Liens

& Encumbrances Remaining at Time of Sale

Signature of declarant or agent determining tax

EASEMENT DEED

PM 31144652

LONGS DRUG STORES CALIFORNIA, LLC, a California limited liability company, successor by conversion to LONGS DRUG STORES CALIFORNIA, INC, a California corporation,

hereinafter called Grantor, hereby grants to PACIFIC GAS AND ELECTRIC COMPANY, a California corporation, PACIFIC BELL TELEPHONE COMPANY, a California Corporation, dba AT&T California ("AT&T"), hereinafter collectively called Grantee, the right from time to time to construct, reconstruct, install, inspect, maintain, replace, remove, and use facilities of the type hereinafter specified, together with a right of way therefor, within the easement area as hereinafter set forth, and also ingress thereto and egress therefrom, over and across the lands of Grantor situate in the County of Nevada, State of California, described as follows:

(APN 57-260-18)

Parcels 3 and 5 as shown upon the Parcel Map filed for record April 1, 2002 in Book 19 of Parcel Maps at page 88, Nevada County Records.

Said facilities and easement area are described as follows:

Such underground conduits, pipes, manholes, service boxes, wires, cables, and electrical conductors; aboveground marker posts, risers, and service pedestals; underground and aboveground switches, fuses, terminals, and transformers with associated concrete pads; and fixtures and appurtenances necessary to any and all thereof, as Grantee deems necessary for the distribution of electric energy and communication purposes located within the strip of land outlined by heavy dashed lines on the print of Grantee's Drawing Exhibit "A," Sheets 1 and 2 of 2 attached hereto and made a part hereof.

The foregoing description is based on surveys made by Grantee in February 2016. The basis of bearings used is based on the tie from the south quarter corner of Section 21, monumented by a found 2 inch diameter aluminum cap in asphalt marked "LS 4728" to the found ¾ inch iron pipe with cap marked "LS 3959," as shown on the Record of Survey filed for record August 11, 2009 in Book 14 of Surveys at page 103, Nevada County Records, which course according to said Record of Survey has a bearing of South 53°24'26" East and a distance of 405.21 feet. PARCEL MAP NO. PM 99-002, filed

for record April 1, 2002 in Book 19 of Parcel Maps at page 88 was rotated 0°33'23" counter clockwise from N61°47'04"E along Combie Rd. to N61°13'41"E to align with said Record of Survey.

Grantor further grants to Grantee the right, from time to time, to trim or to cut down any and all trees and brush now or hereafter within said easement area, and shall have the further right, from time to time, to trim and cut down trees and brush along each side of said easement area which now or hereafter in the opinion of Grantee may interfere with or be a hazard to the facilities installed hereunder, or as Grantee deems necessary to comply with applicable state or federal regulations.

Grantor shall not erect or construct any building or other structure or drill or operate any well within said easement area.

The legal description herein, or the map attached hereto, defining the location of this utility distribution easement, was prepared by Grantee pursuant to Section 8730 (c) of the Business and Professions Code.

The provisions hereof shall inure to the benefit of and bind the successors and assigns of the respective parties hereto.

Dated: Hernary 7, 2019.

LONGS DRUG STORES CALIFORNIA, LLC, a California limited liability company, successor by conversion to LONGS DRUG STORES CALIFORNIA, INC, a California corporation

Cheryl A. Green
Assistant Secretary

Print Name and Title

By

Print Name and Title

# **ACKNOWLEDGMENT**

A notary public or other officer completing this certificate verifies only the identity of the individual who signed the document to which this certificate is attached, and not the truthfulness, accuracy, or validity of that document.

State of Rhode Island County of Providence

On February 7, 2019, before me,

GAIL L. BEAULIEU,

(insert name and title of the officer)

oublic.

personally appeared Cheryl A. Green, Assistant Secretary,

who proved to me on the basis of satisfactory evidence to be the person(s) whose name(s) is/are subscribed to the within instrument and acknowledged to me that he/she/they executed the same in his/her/their authorized capacity(ies), and that by his/her/their signature(s) on the instrument the person(s), or the entity upon behalf of which the person(s) acted, executed the instrument.

I certify under PENALTY OF PERJURY under the laws of the state of Rhode Island that the

foregoing paragraph is true and correct.

WITNESS my hand and official seal.

Signature

Gail L. Beaulieu
Notary Public 28998
State of Rhode Island
My Comm. Expires 06/27/2021

Attach to LD 2114-08-0933

The Area and Division: Area 6, Sierra Division

Land Service Office: Auburn

Operating Department: Electric Distribution

USGS location: M.D.M., T.14N. R.8E., Sec. 21, SE 1/4 of SW 1/4, and Sec. 28, NE 1/4 of NW 1/4

FERC License Number(s): N/A

PG&E Drawing Number(s): 31144652

UNIFIED MAP GRID NO.: AV116-K21 & O01 (PLAT NO.: R-08-03)

LD of any affected documents: N/A

LD of any Cross-referenced documents: N/A

TYPE OF INTEREST: 04, 06 and 43

SBE Parcel Number: N/A

(For Quitclaims, % being quitclaimed): N/A PM # with Operation #: PM 31144652 Op 0070

JCN: N/A

County: Nevada

Utility Notice Numbers: N/A

851 Approval Application No. N/A Decision N/A

Prepared By: M7M5 Checked By: GPY1 County of Nevada 950 Maidu Nevada City, CA 95555 Public Works Department PLEASE DO NOT RECORD

**TCE 5726018** 

# TEMPORARY CONSTRUCTION EASEMENT APN 57-260-18

For valuable consideration receipt of hereby acknowledged, Longs Drug Stores California, L.L.C., a California limited liability company, successor by conversion of Longs Drug Stores, Inc, a California corporation ("GRANTOR"), hereby GRANTS to the County of Nevada, a Political Subdivision of the State of California ('GRANTEE"), a Temporary Construction Easement ("TCE") over, upon and across all that real property in the unincorporated area of the County of Nevada, State of California, situated at 10045 Combie Road (APN 57-260-18) as delineated on Exhibit "F" and "G" attached hereto and made a part hereof (the "Easement Area").

- (a) This TCE shall be for the purpose of construction activities related to the GRANTEE'S Combie Road Highway 49 Improvement Project including, but not limited to, and use for ingress and egress, road and sidewalk construction areas, and all other activities whatsoever in nature incidental to the construction of the specified project.
- (b) GRANTEE will not construct or maintain any walls, fences, barriers, buildings or structures of any nature on the Easement Area or any portion thereof. In no event shall Grantee or any of its employees, agents, representatives, contractors, subcontractors, consultants or invitees, bring or store any hazardous materials, construction debris or any other materials on the Easement Area or any portion thereof.
- (c) GRANTOR, and its respective successors, assigns, employees, contractors, subcontractors, and invitees, shall have the right to make any use of the Easement Area, whether on, above or below its surface, for any lawful purpose, except that any structure or use shall not interfere in any manner with GRANTEE's exercise of its temporary easement rights hereunder.
- (d) GRANTEE shall, at its sole cost and expense, restore any portion of the Easement Area that is disturbed or altered in connection with the Work.
- (e) GRANTEE shall provide GRANTOR with not less than seven (7) business days' prior written notice of the commencement of the Work at the following address:

Longs Drug Stores California, L.L.C. c/o CVS Health Corporation
One CVS Drive, MC 1105
Woonsocket, RI 02895

Attention: Property Administration, CVS Store No. 3947

- (f) In performing the Work within the Easement Area, GRANTEE shall not (i) cause any disruption to the business operations being conducted by GRANTOR on GRANTOR's Property; (ii) will not encroach along all areas of GRANTOR's Property at the same time; (iii) cause interference with vehicular and pedestrian ingress, egress and access to and from GRANTOR's Property, and/or with the use of any drive-through facilities located on GRANTOR's Property; (iii) cause interference with truck access and/or deliveries to GRANTOR's Property; or (iv) cause interruption of any utilities which service GRANTOR's Property. GRANTEE further agrees that it shall not park equipment, vehicles or trucks on GRANTOR's Property or within the Easement Area.
- (g) GRANTEE acknowledges and agrees that GRANTEE and its employees, agents, contractors, subcontractors, engineers, representatives, consultants or any other party for whom GRANTEE is responsible will exercise its rights under the Easement at GRANTEE's risk. GRANTOR assumes no risk, liability, responsibility or duty of care as to GRANTEE, its employees, agents, contractors, subcontractors, engineers, representatives, consultants or any other party for whom GRANTEE is responsible hereunder.

This TCE shall become effective January 31, 2019 and shall terminate either upon GRANTOR receiving written notification of the completion of construction of that portion of the project or no later than December 31, 2020.

Dated: February 11, 2019

Longs Drug Stores California, L.L.C., a California limited liability company, successor by conversion of Longs Drug Stores, Inc, a California corporation

By:

Cheryl A. Green
Assistant Secretary

#### **EXHIBIT F**

#### TEMPORARY CONSTRUCTION EASEMENT

A PORTION OF THE SOUTHEAST 1/4 OF THE SOUTHWEST 1/4 OF SECTION 21, TOWNSHIP 14 NORTH, RANGE 8 EAST, M.D.B.& M., IN THE UNINCORPORATED TERRITORY OF NEVADA COUNTY, STATE OF CALIFORNIA; BEING A PORTION OF PARCEL 5, AS SHOWN ON THE PARCEL MAP RECORDED ON APRIL 1, 2002, BOOK 19 OF MAPS AT PAGE 88 OF OFFICIAL RECORDS, NEVADA COUNTY, MORE PARTICULARLY DESCRIBED AS FOLLOWS:

COMMENCING AT THE NORTHWESTERLY CORNER OF SAID PARCEL 5; THENCE ALONG THE NORTHERLY LINE OF SAID PARCEL 5, SAID NORTHERLY LINE ALSO BEING THE SOUTHERLY RIGHT OF WAY LINE OF COMBIE ROAD, NORTHEASTERLY ALONG THE ARC OF A CURVE TO THE LEFT, HAVING A RADIAL BEARING OF N20°32'36"W, A LENGTH OF 50.14, A RADIUS OF 480.00 FEET, AND A CENTRAL ANGLE OF 05°59'06" TO THE TRUE POINT OF BEGINNING; THENCE ALONG SAID NORTHERLY LINE THE NEXT TWO COURSES:

NORTHEASTERLY ALONG THE ARC OF A CURVE TO THE LEFT, HAVING A RADIAL BEARING OF N26°31'42"W, A LENGTH OF 18.68 FEET, A RADIUS OF 480.00 FEET, AND A CENTRAL ANGLE OF 02°13'45": THENCE N61°14'33"E, 13.15 FEET;

THENCE LEAVING SAID NORTHERLY LINE S32°21'18"W, 49.83 FEET; THENCE S69°02'04"W, 42.57 FEET, MORE OR LESS, TO THE WESTERLY LINE OF SAID PARCEL 5; THENCE ALONG SAID WESTERLY LINE N18°46'49"W, 10.88 FEET; THENCE LEAVING SAID WESTERLY LINE N69°02'04"E, 30.49 FEET; THENCE N32°21'18"E, 25.01 FEET TO THE TRUE POINT OF BEGINNING.

CONTAINING A TOTAL OF 981 SQUARE FEET, MORE OR LESS.

BEARINGS ARE BASED ON THE CALIFORNIA COORDINATE SYSTEM OF 1983 (CCS83), ZONE 2, EPOCH DATE OF 1991.35.

THIS DESCRIPTION WAS PREPARED UNDER MY DIRECTION IN CONFORMANCE WITH SECTION 8726 OF THE BUSINESS AND PROFESSIONS CODE OF THE STATE OF CALIFORNIA.

8926

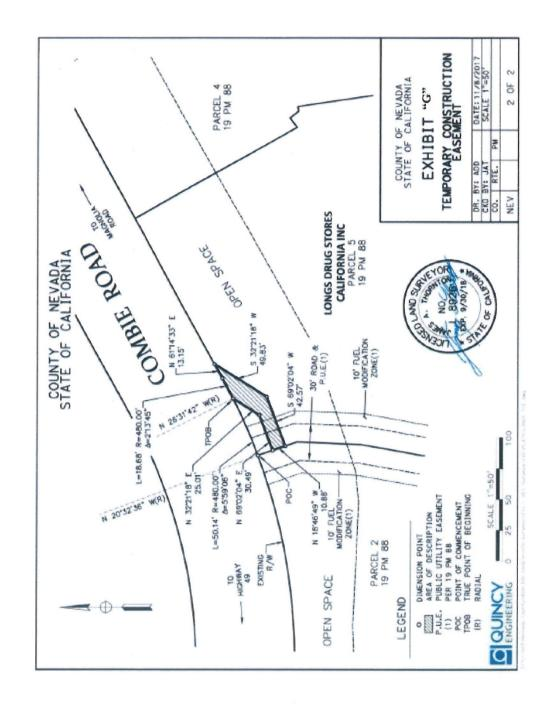
CA

EXP. 9/30/18,

EXHIBIT "B" BEING PAGE 2 OF 2 IS HEREIN MADE PART OF THIS DESCRIPTION.

JAMES A. THORNTON PLS L8926 DATE

PAGE 1 OF 2



# CALIFORNIA ALL-PURPOSE ACKNOWLEDGMENT

A notary public or other officer completing this certifical document to which this certificate is attached, and not the	te verifies only the identity of the individual who signed the e truthfulness, accuracy, or validity of that document.
State of California Prode Is land, County of Providence	ail L. Beauhen
On tebruary 1, 2017 before me, 51	all hi reconstruct
Dane'	Here Insert Name and Title of the Officer
personally appeared	40 Oxeen
	Name(s) of Signer(s)
subscribed to the within instrument and acknowle	evidence to be the person(s) whose name(s) is/are edged to me that he/she/they executed the same in s/her/their signature(s) on the instrument the person(s), ted, executed the instrument.
Car. Car.	of the State of California, that the foregoing paragraph is true and correct.
Notar, E	WITNESS my hand and official seal.
Public	Signature Warl & Beaulier
200	Galft: Béadleu
OF D. 1510 MM	Notary Public 28998
Rhode Island	State of Rhode Island
Place Notary Seal Above	My Comm. Expires 06/27/2021
Though this section is optional, completing this	information can deter alteration of the document or form to an unintended document.
Description of Attached Document	
Title or Type of Document: Number of Pages: Signer(s) Other Than	Document Date:
	named Above.
Capacity(ies) Claimed by Signer(s) Signer's Name:	Signer's Name:
☐ Corporate Officer — Title(s):	☐ Corporate Officer — Title(s):
☐ Partner — ☐ Limited ☐ General	☐ Partner — ☐ Limited ☐ General
☐ Individual ☐ Attorney in Fact	☐ Individual ☐ Attorney in Fact
☐ Trustee ☐ Guardian or Conservator ☐ Other:	☐ Trustee ☐ Guardian or Conservator ☐ Other:
Signer Is Representing:	Signer Is Representing:
0	