Mardalyne Caldwell 17860 Cattle Drive



Outdoor Events - Weddings

- Temporary events allowed w/ no review
- Events allowed in AG zone w/ Use Permit
- Financial Benefit

Caterers, photographers, florists, DJ's, vendors Restaurants, hotels, etc.

Beautiful location

Solar

Composting

Organic Garden

Orchard

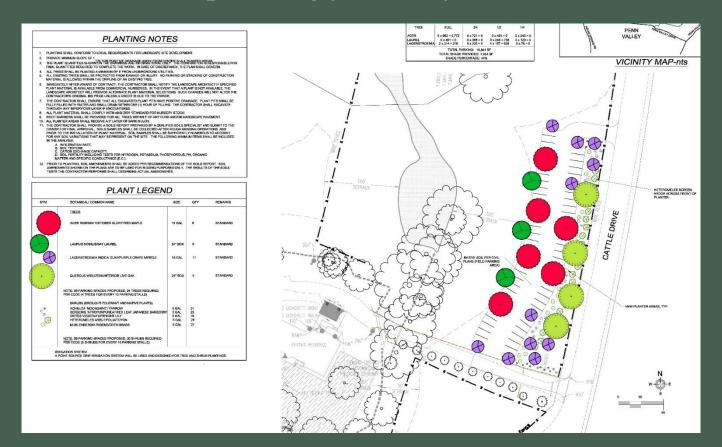
Vineyard

Environmental Review (CEQA)

- Biological
- Cultural
- Traffic
- Noise
- Drainage / Hydrology
- Public Process

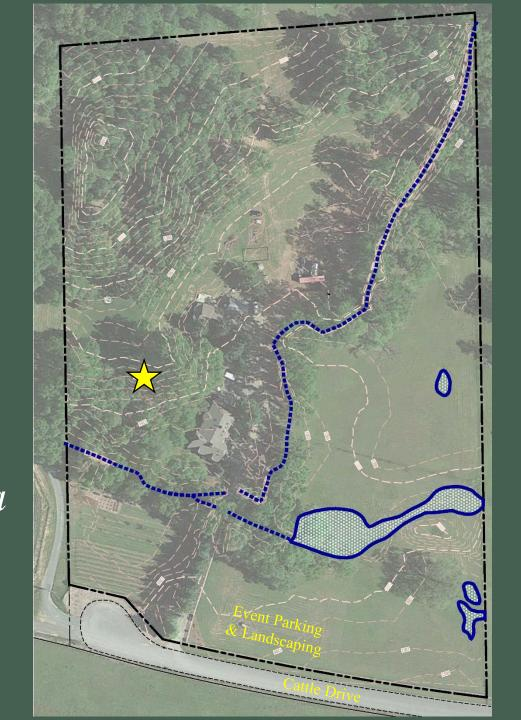
Modifications

- Landscape Plan Revised Oak Trees versus Ornamental
- Event Parking Gravel removed; no grading
- Proposed Move parking further from stream & wetlands



Appellant:

Waterways not
accurately mapped—
believes ephemeral
stream crosses
proposed parking area



Drainage

- Topographic Survey 1' contour intervals
- 10+ Field Surveys Biologist and Engineers

March, 2016 – October, 2016

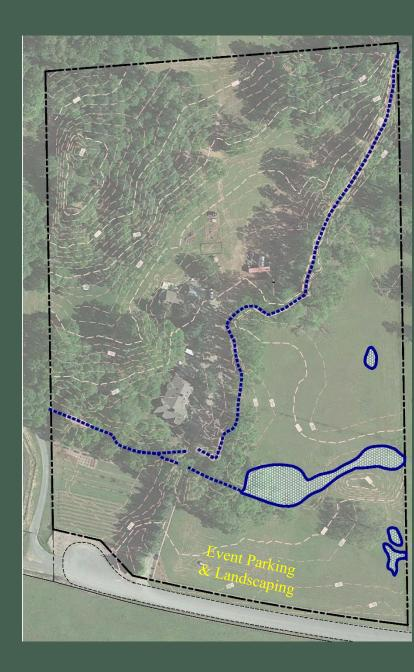
- Biological Inventory
- (2) Management Plans

Tina Costella, Costella Environmental Consulting

July, 2017 – April, 2019

- (2) Additional Management Plans
- Additional Drainage Evaluations

Greg Matuzak, Biological Resources Consultant





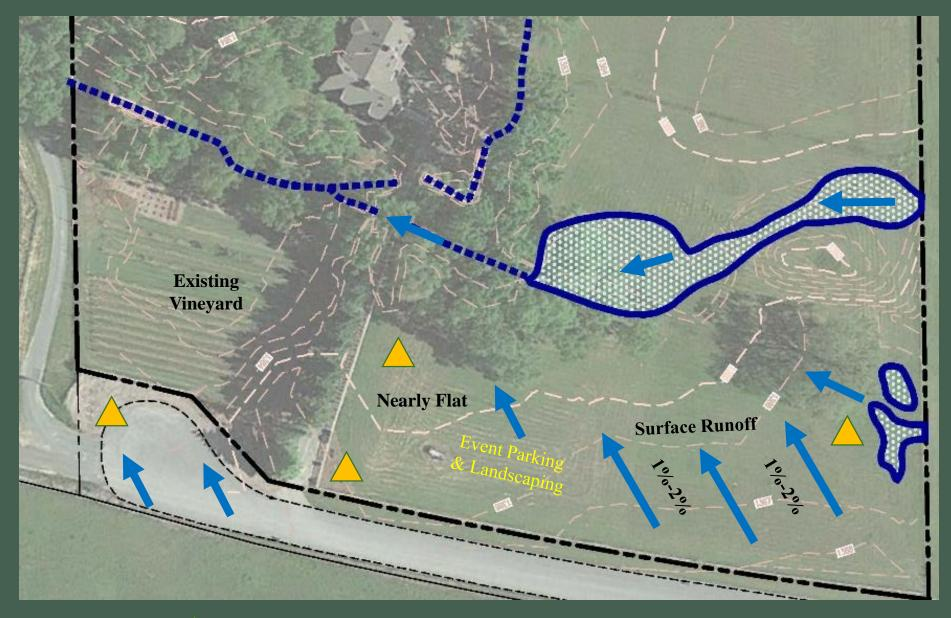




The Union – NC Weather

...third wettest February on record with 21.93 inches, said National Weather Service meteorologist Brendon Rubin-Oster.

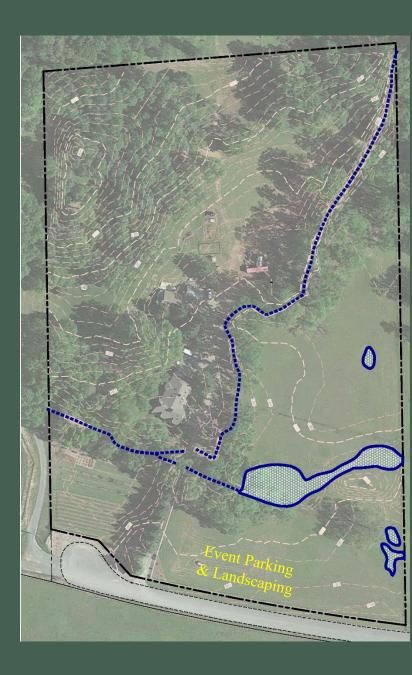
Rainfall in March not letting up in Nevada County...



Ponding During Heavy Rainfall

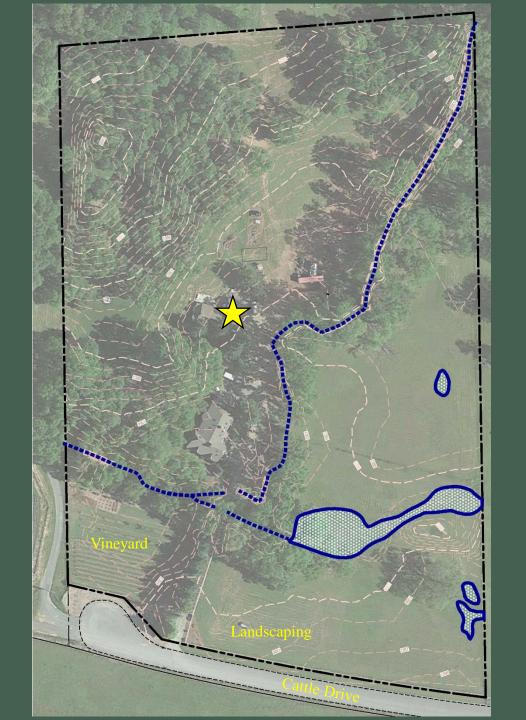
Summary - Drainage:

- 1. Waterways are accurately mapped;
- 2. Event Parking & additional landscaping will NOT alter existing drainage patterns.



Applellant:

Incompatible w/agriculture





















Summary – Ag Compatibility:

- Ag Management Plan waived (March 29, 2018) Based on a visual survey of the property and testimony from members of the Ag Advisory Commission, there would be minimal impacts to farmland
- Impacts to the site \sim < than 1/4 acre (< 2% of site)
- Existing agriculture on site (vineyard, organic garden, orchard, grazing, ag buildings)
- Does not preclude agriculture on-site or surrounding areas



















Summary

- CEQA review Properly mitigated to LTS
- Allowed use w/ Use Permit in AG zone
- Unanimously approved by Planning Commission
- No unmapped streams
- Does not preclude agriculture on- or off-site
- No loss of agricultural land
- Provides a valuable service to our community
- Positive economic impact to area
- Use Permit provides proper mitigations and an enforcement mechanism

