

RESOLUTION No. 76-47

OF THE BOARD OF SUPERVISORS OF THE COUNTY OF NEVADA

RESOLUTION APPROVING CONTRACT UNDER THE WILLIAMSON ACT

WHEREAS, the Board of Supervisors of the County of Nevada have, by proper resolution, adopted the Williamson Act for the County of Nevada, as provided by the laws of the State of California, and

WHEREAS, the Board of Supervisors by Resolution 75-93 established the criteria for property owners within the County of Nevada to qualify under the terms of said Act, and

WHEREAS, property owned by PHILIP L. PERSONENI and JOHANNA
PERSONENI, et al has qualified under the criteria established by the Board
of Supervisors to come under the provisions of the Williamson Act.

NOW, THEREFORE, BE IT RESOLVED that the Board of Supervisors approves the Nevada County Agricultural Preserve Contract entered into on the <u>24th</u> day of February, 1976, executed by PHILIP L. PERSONENI and JOHANNA PERSONENI, et al and authorizes the Chairman of the Board to sign said contract on behalf of the County.

of Supervi	sors of	the County of	Nevada	at a reg	gular
24th_	day of _	February	and the second s	, 19_	76_,
Ayes:	Supervisors	s Ralph Buchanan,	Robert H.	Wilder	
		Mike McKee, Eric	W. Rood	, William F	. Curran.
Noes:					
Absent:					
	1				
	Ayes:	Ayes: Supervisors Noes:	Ayes: Supervisors Ralph Buchanan, Mike McKee, Eric	Ayes: Supervisors Ralph Buchanan, Robert H. Mike McKee, Eric W. Rood Noes:	Ayes: Supervisors Ralph Buchanan, Robert H. Wilder Mike McKee, Eric W. Rood, William F

DATE	COPIES SENT TO
2-27-76	Recorded copy faled with
	Assessor, received by
	Wall Xee Symmer
2-27-75	Planning, Co. Counsel
	Philip & Johanna Personeni



RECORDED AT REQUEST OF COUNTY OF NEVADA

FEB 27 1976

AT_MIN. PAST_ZO CLUCK AM

NEVADA COUNTY, CALIFORNIA

FEE: No fee fly a strike in

RECORDER

RESOLUTION No. 76-47

OF THE BOARD OF SUPERVISORS OF THE COUNTY OF NEVADARINATALES

RESOLUTION APPROVING CONTRACT UNDER THE WILLIAMSON ACT

WHEREAS, the Board of Supervisors of the County of Nevada have, by proper resolution, adopted the Williamson Act for the County of Nevada, as provided by the laws of the State of California, and

WHEREAS, the Board of Supervisors by Resolution 75-93 established the criteria for property owners within the County of Nevada to qualify under the terms of said Act, and

WHEREAS, property owned by PHILIP L. PERSONENI and JOHANNA
PERSONENI, et al has qualified under the criteria established by the Board
of Supervisors to come under the provisions of the Williamson Act.

NOW, THEREFORE, BE IT RESOLVED that the Board of Supervisors approves the Nevada County Agricultural Preserve Contract entered into on the <u>24th</u> day of February, 1976, executed by PHILIP L. PERSONENI and JOHANNA PERSONENI, et al and authorizes the Chairman of the Board to sign said contract on behalf of the County.

PASSED AND ADOPTED by the Board	of Superv	isors of th	e County of Nevada	at a regular
meeting of said Board, held on the	24th	day of	February	, 19 <u>76</u> ,
by the following vote of said Board:				
ATTEST; THEO. A. KOHLER, Jr. County Clerk and ex-officio Clerk of the Board of Supervisors By fantty Hulman Deputy Clerk	Ayes: Noes: Absent:		alph Buchanan, Robert F iike McKee, Eric W. Roo	
THE FOREGOING INSTRUMENT IS A		DATE	COPIES SEN	т то

THE FOREGOING INSTRUMENT IS A CORRECT COPY OF THE ORIGINAL PLAN #76-49 ON FILE IN THIS OFFICE ATTEST: FEB 2 7 1976

THEO A. KOHLE JR.
County Clerk and ex-officio Clerk,
Board of Supervisors
COUNTY OF MEYADA
Deputy

(For Count			
¿0			
(Owner			
1	The second residence of the second second	 	
(
(Preserve	Tyne		
(11000100	TABC		

NEVADA COUNTY AGRICULTURAL PRESERVE CONTRACT

THIS CONTRACT, made and entered into this 24th
day of February, 1976, by and between the COUNTY OF
NEVADA, à political subdivision of the State of California,
hereinafter referred to as "County" and Philip L. and Johanna Personeni
, hereinafter collectively referred
to as "Owner".

RECITALS

WHEREAS, both Owner and County desire to limit the use of the subject property to agricultural and compatible uses in order to preserve a maximum amount of agricultural land, to conserve the State's economic resources, to maintain the agricultural economy, and to assure a food supply for future residents, to discourage premature and unnecessary conversion of agricultural land to other than agricultural uses, recognizing that such land has public value and constitutes an important physical, social, aesthetic and economic asset to the County; and

WHEREAS, the placement of the subject property in an agricultural preserve and the execution and approval of this Contract is a determination that the highest and best use of the subject property during the term of the Contract or any

renewal thereof is for agricultural and compatible uses, all as hereinafter defined; and

WHEREAS, Owner and County intend the terms, conditions and restrictions of this Contract to be substantially similar to those required for contracts by the California Land Conservation Act of 1965 (as amended), and intend that this Contract shall constitute an "enforceable restriction" as that term is defined and used in California Revenue and Taxation Code Section 402.1, 422, 423, and 1815.7. Definitions contained in Section 421 of the Revenue and Taxation Code, as they now read, may be hereinafter amended as applicable.

NOW, THEREFORE, both Owner and County in consideration of the mutual promises, covenants and conditions herein contained and the substantial public benefits to be derived therefrom, do hereby agree as follows:

and Resolution 75-93 of the Board of Supervisors of the Gounty of Nevada. This contract is made and entered into pursuant to the California Land Conservation Act of 1965 (Chapter 7 of Part 1 of Division 1 of Title 5 of the California Government Code, commencing with Section 51200), as amended, and is subject to all the provisions of said Act as are herein incorporated by reference, including any subsequent amendments thereto. This contract is also made and entered into pursuant to Resolution 75-93 of the Board of Supervisors of the County of Nevada, and is subject to all the provisions of said Resolution as are herein incorporated by reference, including any subsequent amendments thereto.

- 2. Consideration and Waiver of Payment. Owner shall not receive any payment from County in consideration of the obligations imposed under this Contract, it be recognized and agreed that the consideration for the execution of this Contract is the substantial public benefit to be derived therefrom, and the advantage that may accure to Owner as a result of the effect upon the assessed value of the property contained herein.
- 3. Restriction on Use of Property. During the term of this Contract, and any and all renewals thereof, the property described in Exhibit "A" shall not be used by Owner, or Owners successors in interest, for any purpose other than uses allowed in the zoning district in which the property is located.
- 4. Term of Contract. This Contract shall have an initial term of no less than ten (10) years, commencing as of the first day of January next succeeding the date of execution. This Contract shall be automatically renewed on each succeeding January 1st, which shall be deemed to be the annual renewal date of this Contract, and upon each such renewal, one (1) additional year shall be automatically added to the initial term, hereof, unless notice of non-renewal is given as provided in Paragraph 5 hereof.
- 5. Notice of Non-Renewal. (a). If either party desires in any year not to renew this Contract, that party shall serve written notice of non-renewal of the contract upon the other party in advance of the annual renewal date of this Contract. Unless such written notice of non-renewal is served by the

landowner at least ninety (90) days prior to the renewal date, this Contract shall be considered renewed as provided in parpagraph 4 above. (b). In the event County shall serve written notice of non-renewal of this Contract, the Owner, within ten (10) days after receipt thereof, may submit to County a written protest of such non-renewal. County may, at its discretion, at any time prior to the next following renewal date thereafter, withdraw such notice of non-renewal and in such event this Contract shall continue as if no such notice of non-renewal had been submitted. (c). A written notice of non-renewal submitted by Owner shall relate to the entire property described in Exhibit "A" hereto, except that Owner may make application to the Board of Supervisors of County for permission to submit a notice of non-renewal in relation to only a portion of said estate property, and if such permission is granted, said written notice of non-renewal may relate to such portion of said entire property. (d). If either party serves written notice of non-renewal in any year within the time limits of (a) above, this Contract shall remain in effect for the balance of the period remaining since the original execution or the last renewal of this Contract, as the case may be.

6. Assessment. On each assessment year, commencing with the first assessment year following execution of this Contract and continuing until notice of non-renewal shall be given by either of the parties hereto pursuant to the provisions of Paragraph 5 hereof, the Nevada County Assessor

shall assess the subject property by annually discounting its market value over the balance of the term of the contract by the annual present worth factor; provided, however, that this paragraph shall be subject to the right of the State of California to provide for other methods for the assessment of the subject property either before or after notice of non-renewal through appropriate legislation and in the event the State of California shall adopt such legislation, then and in that event, it is agreed and understood that the Nevada County Assessor shall assess the subject property in accordance with such legislation and any amendments thereto.

It is further agreed and understood that this paragraph shall not limit, abridge or restrict the provisions of Paragraph 10 hereof, providing for assessment of the subject property in connection with the cancellation of this Contract, pursuant to the provisions thereof.

7. Automatic Termination by Eminent Domain. Upon the filling of any action in eminent domain for the condemnation of the fee title of any land described herein, or of less than a fee interest which will prevent said land being used for any authorized agricultural use, or compatible use, or upon the acquisition in lieu of condemnation of the fee title of any land described herein or such acquisition of less than a fee interest which will prevent the land being used for authorized use, this Contract is null and void upon such filing or acquisition as to the portion of the land described herein so taken or acquired, and the

condemning agency shall proceed as if this Contract never existed.

Annexation. This Contract shall be transferred from County to any succeeding City or County acquiring jurisdiction over the subject property in the manner provided for in Section 51243 of the California Government Code. On the completion of annexation proceedings by a City, that City shall succeed to all rights, duties and powers of the County under this Contract for that portion of the subject property annexed to the City, unless the subject property was within one (1) mile of the annexing City on the date of execution of this Contract, and the City had, pursuant to California Government Code Section 51243.5, previously filed its resolution protesting the execution of this Contract. If such resolution had been filed by the City, then upon annexation the City may exercise its option not to succeed to this Contract and this Contract shall become null and void as to that portion of the subject property annexed by the City. Likewise, in such event Owner shall not be required to pay the cancellation fee provided for in Paragraph 10 of this Contract, unless Owner had a right to object to the annexation pursuant to Section 35009 and 35009.1 of the California Government Code and failed to do so, in which event the Owner shall be required to pay said cancellation fee in the manner provided for in Paragraph 10 of this Contract.

- 9. Contract Subject to Exercise of Police Power.

 Nothing in this Contract shall limit or supercede the planning, zoning, health, safety and other police powers of the County, and the right of the County to exercise such powers with regard to the subject property.
- 10. <u>Cancellation</u>. This Contract may not be cancelled by either Owner or County acting unilaterally or by mutual agreement of the parties, except following notice and hearing thereon conducted in the manner provided by Section 51282 and following of the California Government Code and a finding by the Nevada County Board of Supervisors that such cancellation is consistent with the purposes of the California Land Conservation Act, Resolution 75-93 of the Board of Supervisors of the County of Nevada, and is in the public interest.

It is understood that the existence of an opportunity for another use of the said real property shall not be sufficient reason for the cancellation of this Contract.

A potential alternative use of the land may be considered only if there is no proximate, non-contracted land suitable for the use to which it is proposed this land be put.

Likewise, the uneconomic character of a particular existing agricultural use shall not be sufficient reason for cancellation of the Contract, and the uneconomic character of the existing use will be considered only if there is no other reasonable or comparable agricultural use to which the land may be put.

As part of any application by landowner for the cancellation of this Contract, Owner shall acknowledge his readiness and willingness to pay to the County Treasurer, as a cancellation of the Contract fee, for each and every year this Agreement has been in effect, plus a compounded interest component to be determined by an announced rate which has the same yield rate for long term United States Government Bonds as published by the Federal Reserve Board for each year, rounded to the nearest one-quarter percent or an amount equal to fifty percent (50%) of the cancellation valuation of the property, pursuant to Chapter 7, Article 5, Paragraphs 51283 and 51283.3 of the California Government Code, whichever is greater. Collection and distribution of the cancellation fee shall likewise be carried out in the same manner as specified by Section 51283 (d) and County shall have all lien rights as provided by Section 51283 of the California Government Code for the recovery of said cancellation fee.

Upon tentative approval of County for the cancellation of this Contract, a certificate in the form as provided in Government Code Section 51283.3 shall be recorded with the County Recorder of the County of Nevada.

The following actions shall cause the Board of Supervisors to issue immediate notice of public hearing for consideration of cancellation of the contract:

(A) Any modification of the boundaries of the land described in the contract.

- (B) Notification from the County Resource Conservation

 District that the owner of the land under contract

 has not performed within the time frame of the

 conservation plan included in the application for

 contract.
- (C) Failure of the applicant to show an annual gross profit of \$3,000.00 derived from agricultural production on the property.
- 11. Automatic Termination. If it should be finally determined by Judicial proceeding that this Contract does not constitute an enforceable restriction within the meaning of California Revenue and Taxation Code, except for an unenforceability arising out of the non-renewal of this Contract, for any tax year during the term of this Contract or any renewals thereof, then and in that event this Contract shall be null and void, and without further effect, and the property subject to this Contract shall be from that time fee from any restriction whatsoever under this Contract.
- 12. Enforcement of Contract. Any conveyance, contract or authorization (whether oral or written) by Owner or his successors in interest which would permit use of the above-described land contrary to the terms of this Contract, or the provisions of Exhibit "A" hereof, may be declared void by the County's Board of Supervisors; such declaration or the terms and provisions of this Contract may be enforced by County by an action filed in the Superior Court of the County for the purpose of compelling compliances or restraining breach thereof. It is understood and agreed that the enforcement

proceedings provided in this Contract are not exclusive and both the Owner and County may pursue their legal and equitable remedies.

- County harmless from any demand, claim, cause of action or action for damages involving the Owner's interest or rights in and to the real property described herein. Person or persons signing this Contract represent that they are Owners of the real property entitled to and possessing the authority to enter into this Contract and to bind the real property in accordance with this Contract.
- 14. Costs of Litigation. In case the County shall, without any fault on its party, be made a party to any litigation commenced by or against Owner, the Owner shall and will pay all costs together with reasonable attorney's fees incurred by or imposed upon County by or in connection with such litigation; further, Owner shall and will pay all costs and reasonable attorney's fees which may be incurred or paid by County in enforcing the convenants and agreements of this Contract.
- 15. Severability. It is understood and agreed by the parties hereto that if any of these provisions shall contravene or be invalid under any law, such contravention of invalidity shall not invalidate the whole Contract, but it shall be construed as if not containing the particular provision or provisions held to be invalid, and the rights and obligations of the parties hereto shall be construed and enforced accordingly.

- 16. Successors in Interest. This Contract shall constitute a covenant running with the land herein described, and shall be binding upon and insure to the benefit of the heirs, successors and assigns of the parties hereto. This Contract may be enforced by either party or by any owner of land within the same agricultural preserve which is subject to a similar Contract. The land under this Contract cannot be subdivided into smaller parcels, but the land covered by the Contract may be sold in total.
- 17. Assessment Information. Owner agrees to provide County, upon request, with all information concerning Owners agricultural activities upon the subject property, including income derived, capital expenditures and expenses incurred in the course of Owner's agricultural pursuits in relation to the subject property. Said information will be necessary to implement the assessment process, pursuant to the California Land Conservation Act of 1965 (as amended), and said information shall be, at the request of the County, verified by a public accountant, without expense to County.

STABATT

IN	WITNE	SS WHER	EOF, C	wner	and	Count	y have	here	unto
execute	d this	Contra	ct the	day	and	year	first	above	written.

OWNER(S)
Philip Liversoneni
Jakanna Renoveni

COUNTY OF NEVADA, a political subdivision of the State of California

BY /

HAIRMAN of its Board of Supervisors

ATTEST:

COUNTY CLERK of the County of Nevada, State of California and Ex-Officio Clerk of its Board of Supervisors

SUBROGATION

We, the undersigned, trust deed or other encumbrance holders, do hereby agree to, and agree to be bound by, the terms of this Contract.

NAME	NATURE OF INTEREST OF ENCUMBRANCE

QUITCIAIM DEED

FOR VALUABLE CONSIDERATION, receipt whereof is hereby acknowledged, Louis M. Personeni, of the County of Nevada, State of California, does hereby remise, release, and quitclaim to Phillip L. Personeni and Johanna Personeni, his wife, of the same place, in joint tenancy, all that certain real property situate in the County of Nevada, State of California, described as follows:

PARCEL NO. 1: The Northeast one-quarter of the Southwest one-quarter (NE; of SW±); the North one-half of the Southeast one-quarter (N± of SE±); the South one-half of the Southeast one-quarter (S± of SE±), and the Southeast one-quarter of the Southwest one-quarter (SE± of SW±) of Section Seven (7), Township Sixteen (16) North, Range Eight (8) East, M.D.M., more particularly described as follows, to-wit:

Commencing at the southeast corner of said Section 7, Township and Range aforesaid, thence with true bearings, along the southerly boundary of said Section 7, South 89° 05° 40° West 2641.43 feet to the South one-quarter section corner, thereof; thence, South 89° 00° 20° West 1316.80 feet to the Southwest corner of the Southwest quarter of the Southwest quarter; thence, along the Westerly line of said Southeast quarter of Southwest quarter, North 1° 00° 52° West 1317.39 feet to the Northwest corner thereof, identical with the southwest corner of the said Northeast quarter of the Southwest quarter; thence, along the westerly line, thereof North 1° 00° 52° West 1317.39 feet to the Northwest corner thereof, thence, along the Northerly line, thereof, North 88° 53° 15° East, 1278.01, feet to the Northeast corner thereof, identical with the Northwest corner of the said North half of the Southeast quarter; thence along the Northeast corner thereof, identical with the East one-quarter section corner of said section 7; thence, along the East line of said Section 7, identical with the east lines of said North half of Southeast quarter and South half of Southeast quarter, South 1° 17° 40° East 2647.05 feet to the place of beginning, containing 239.44 acres, more or less.

EXCEPTING THEREFROM, as to the portion thereof included in the description of that certain 80 acre tract of land conveyed by the deed dated February 9, 1948, recorded March 4, 1948, in Book "126" of Official Records, page 343, executed by the Crocker First National Bank of San Francisco, the duly appointed, qualified and acting Executor of the Last Will and Testament of J. E. Taylor, sometimes known as Joseph E. Taylor, deceased, to Phil Personeni and Johanna Personeni, the following:

- (a) A two-thirds (2/3rds) interest in and to the minerals as conveyed by the deed dated October 15, 1915, recorded October 29, 1915, in Book "122" of Deeds, at page 276, executed by Joseph Earl Taylor, to Charles H. Taylor and Edward F. Taylor.
- (b) The mineral, ore and metal under said property with the right to extract the same and with the right of ingress and egress for the purpose of prospecting for and extracting said mineral, ore and metal, together with a reservation of enough of the surface of said property as may be reasonably necessary for the proper and convenient prospecting for or extracting of said mineral, ore and metal; provided, however, that any exercise of said reserved right to prospect for and/or extract any mineral ore and/or metal shall be subject to and upon the condition that if in and about the exercise of any of the aforesaid rights so reserved, any growing crop upon any of the real property aforesaid shall be damaged or destroyed, then and in that event the person or persons so exercising said reserved rights shall pay to the owner or owners of such growing crop the actual value thereof; and provided, further, that in or about the exercise of any of the rights hereinbefore reserved, no building at any time located upon any of said real property shall be damaged or destroyed by the person or persons so exercising said reserved rights, as reserved in the deed dated February 9, 1948, recorded March 4, 1948, executed by the Grocker First National Bank of San Francisco, the duly appointed, qualified and acting Executor of the Last Will and Testament of J. E. Taylor, sometimes known as Joseph E. Taylor, deceased, to Phil Personeni et ux.

PARCEL NO. 2: The Lots numbered One (1) and Two (2) of the Northwest one-quarter; and the East one-half of the Northwest one-quarter of Section 7, Township 16 North, Range & East, M.D.B. & M.

EXCEPTING THEREFROM, as to the portion of said East half of Northwest quarter included in the description of that certain 80 acre tract of land

conveyed by the deed dated February 9, 1948, reforded March 4, 1948, in Book "126" of Official Records, page 343, executed by the Crocker First National Bank of San Francisco, the duly appointed, qualified and acting Executor of the Last Will and Testament of J. E. Taylor, sometimes known as Joseph E. Taylor, deceased, to Phil Personeni and Johanna Personeni, the following:

(a) A two-thirds (2/3rds) interest in and to the minerals as conveyed by the deed dated October 15, 1915, recorded October 29, 1915, Book "122" of Deeds, at page 276, executed by Joseph Earl Taylor, to Charles H. Taylor and Edward F. Taylor.

(b) The mineral, ore and metal under said property with the right to extract the same and with the right of ingress and egress for the purpose of prospecting for and extracting said mineral, ore and metal, together with a reservation of enough of the surface of said property as may be reasonably necessary for the proper and convenient prospecting for or extracting of said mineral, ore and metal; provided, however, that any exercise of said reserved right to prospect for and/or extract any mineral, ore and/or metal shall be subject to and upon the condition that if in and about the exercise of any of the aforesaid rights so reserved, any growing crop upon any of the real property aforesaid shall be damaged or destroyed, then and in that event the person or persons so exercising said reserved rights shall pay to the owner or owners of such growing crop the actual value thereof; and provided, further, that in or about the exercise of any of the rights hereinbefore reserved, no building at any time located upon any of said real property shall be damaged or destroyed by the person or persons so exercising said reserved rights, as reserved in the deed dated February 9, 1948, recorded March 4, 1948, executed by the Crocker First National Bank of San Francisco, the duly appointed, qualified and acting Executor of the Last Will and Testament of J. E. Taylor, sometimes known as Joseph E. Taylor, deceased, to the vestees herein.

PARCEL NO. 3: The North one-half of the Northeast one-quarter (No of NE+) of Section Eleven (11), Township Sixteen (16) North, Range Seven (7) East, Mount Diablo Base and Meridian.

PARCEL NO. 4: The South one-half of the Northeast one-quarter (S_2^{\perp} of NE_4^{\perp}) of Section Fourteen (I_4), and the Northeast one-quarter of the Southeast one-quarter (NE_4^{\perp} of SE_4^{\perp}) of Section Fifteen (I_5), Township Sixteen (I_6) North, Range Seven (I_6) East, Mount Diablo Base and Meridian.

PARCEL NO. 5: The Northwest one-quarter (NW $^{1}_{4}$) of Section Fourteen (14) and the East one-half of the Northeast one-quarter (E $^{1}_{2}$ of NE $^{1}_{4}$) of Section Fifteen (15), Township Sixteen (16) North, Range Seven (7) East, Mount Diablo Base and Meridian.

EXCEPTING THEREFROM all that portion of said Parcel No. 5 conveyed by the deel dated March 23, 1911, recorded March 17, 1911, in Book "Ill" of Deeds, page 399, Nevada County Records, executed by Herbert C. Black and Ida M. Black, his wife, to George Collier, described as follows:

Bounded on the North by lands of Novey, Henry J. Witter and the Green Ranch; on the East and Southeast by the County Road, and on the West and Southwest by the County Road, being a portion of the North one-half of the Northwest one-quarter (N½ of NW½) of Section 14 and a portion of the North one-half of the Northeast one-quarter (N½ of NE½) of Section 15, Township 16 North, Range 7 East, M.D.B. & M., containing about 24 acres, more or less.

VOL 780 PARE 175

Dated: April 16, 1951.

OFFICIAL RECORDS
RECORDED AT REQUEST OF
INTER-COUNTY TITLE CO

APR 2.7 1951

ATAININ PAST/LOCLOCK AMNEVADA COUNTY, CALIFORNIA
FEER 3.00 John & Mattell

1387 douis Mr Persone

State of California)
County of Nevada

On this 16th day of April, 1951, before me, Mm. J. Cassettari, a Notary Public in and for the County of Mevada, State of California, residing therein, duly commissioned and sworn, personally appeared Louis M. Personeni known to me to be the person whose name is subscribed to the within instrument, and acknowledged to me that he executed the same.

IN WHITESS WHEREOF I have hereunto set my hand and affixed my official seal in the county of Nevada the day and year in this certificate first above written.

Notary Polic in and for the County of Mevada, State of California.

RECORDING REQUESTED BY OFFICIAL RECORDS RDED AT REGUSSIE OF AND WHEN RECORDED MAIL TO WIN PAST NEVADA ECHIMIK, GALIFORMIA

Philip L. Personeni 13841 Bitney Springs 13841 Bitney Springs Road Trass Valley, Ca ofely

dress

PARE COCTVOI

SPACE ABOVE THIS LINE FOR RECORDER'S USE

AFFIX I.R.S. 3 IN THIS SPACE

Grant Deed

FOR A VALUABLE CONSIDERATION, receipt of which is hereby acknowledged, PHILIP L. PERSONENI and JOHANNA PERSONENI, his wife,

hereby GRANT(S) to PHILIP L. PERSONENI, JR., FRANCES GATES, and LINDA MILLER,

the following described real property in the County of Nevada

, State of California:


The East Half of the Northeast quarter (E½ of NE¾) and the Northeast quarter of the Southeast quarter (NE¾ of SE¾) of Section 15; and the Northwest quarter (NW¾) and the South half of the Northeast quarter of Section 14, all in Township 16 North, Range 7 East, M.D. B. & M.

EXCEPTING AND RESERVING all of the part of said lands and premises particularly described in that certain deed from Herbert C. Black et ux, to George Collier et al, dated February 23rd, 1911, and recorded on the 17th day of March, 1911, in the Office of the County Recorder of the County of Nevada, State of California, in Book 111 of Deeds at page 399, to which record reference is hereby made for all purposes.

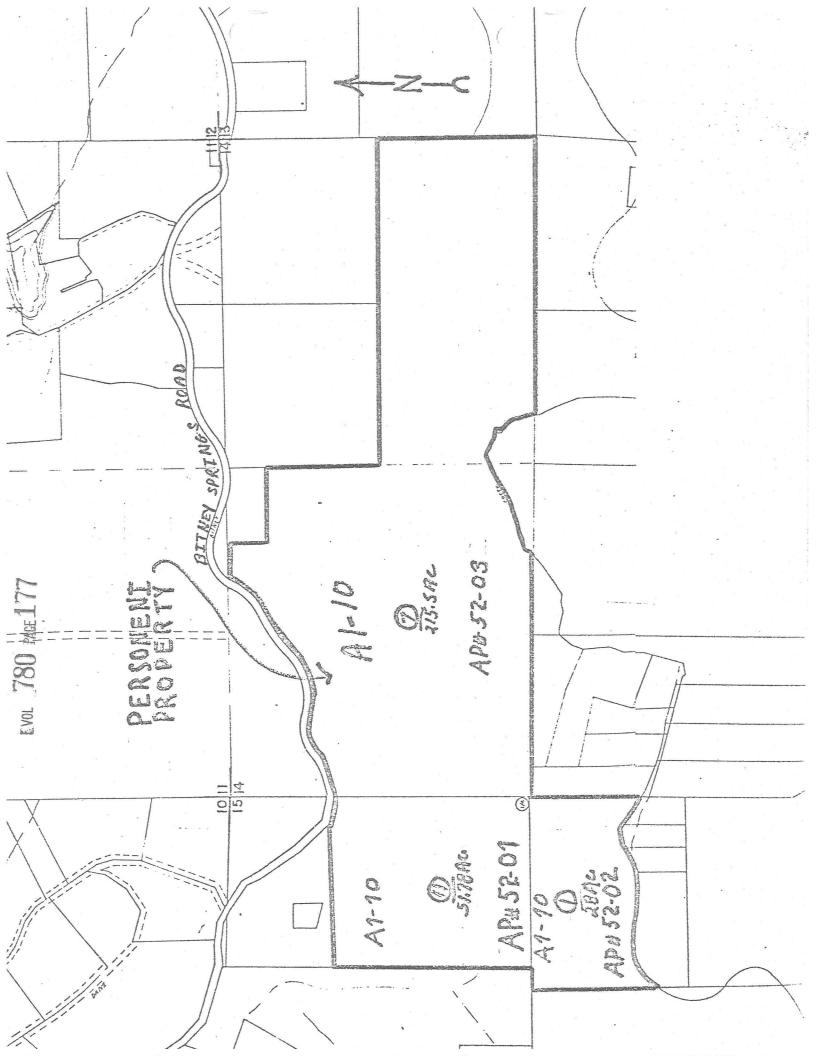
ALSO EXCEPTING THEREFROM all portions of said property which have heretofore been sold.

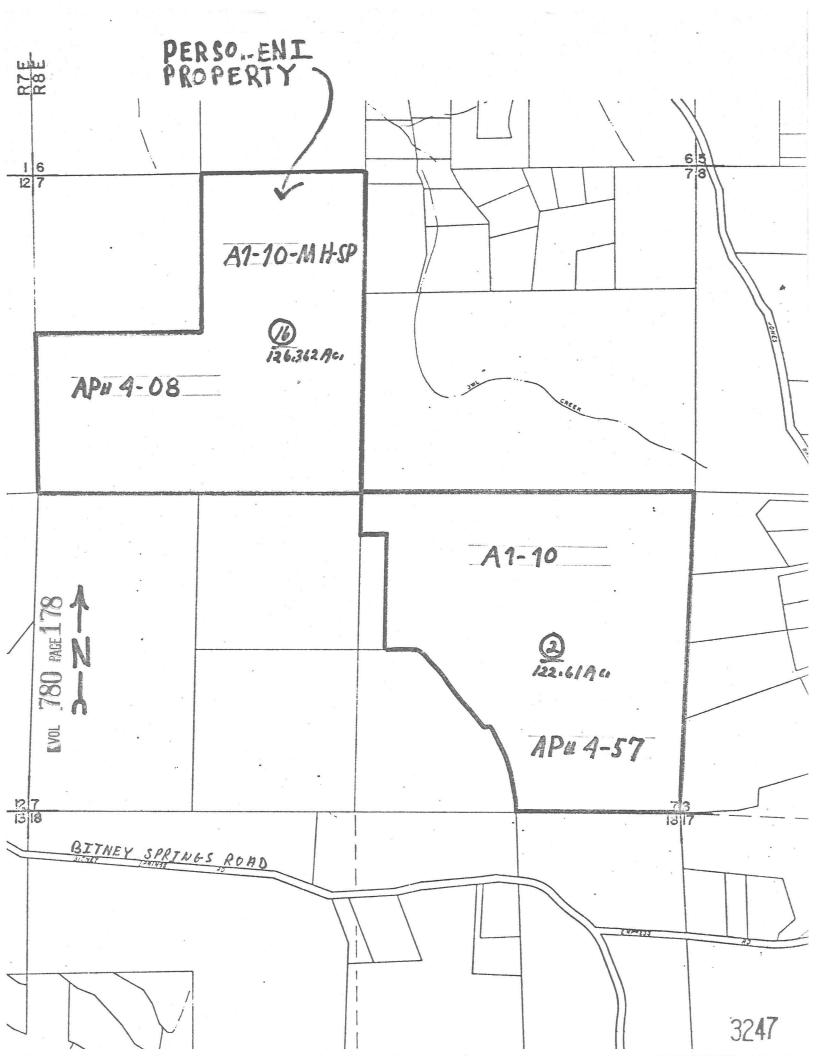
3	STATE OF CALIFORNIA COUNTY OF Nevada	> ss.
	On August 31,1973	before me, the under-
-	signed, a Notary Public in and for said St Philip L. Personeni Personeni, his wife,	
-		, known to me
t	to be the person_Swhose nameS	subscribed to the
t	within instrument and acknowledged that the same.	t_they_executed
7	WITNESS my hand and official seal.	THE THE THE
	Signature Nerathy J. Cafe	LV
	Dorothy J. Ayres Name (Typed or Print	ted)
	7,7,7	

Dated !



DOROTHY J. AYRES NOTARY PUBLIC-CALIFORNIA NEVADA COUNTY







OFFICIAL RECORDS
RECORDED AT REQUEST OF
COUNTY OF NEVADA

FEB 27 1976

AT MIN. PAST TO CLOCK AM.
NEY LITE COUNTY, CALIFORNIA

RECORDER

我们随中高量任务

OF THE BOARD OF SUPERVISORS OF THE COUNTY OF NEVADA

RESOLUTION APPROVING CONTRACT UNDER THE WILLIAMSON ACT

RESOLUTION

as provided by the laws of the State of California, and

WHEREAS, the Board of Supervisors of the County of Nevada have, by proper resolution, adopted the Williamson Act for the County of Nevada,

WHEREAS, the Board of Supervisors by Resolution 75-93 established the criteria for property owners within the County of Nevada to qualify under the terms of said Act, and

WHEREAS, property owned by PHILIP L. PERSONENI and JOHANNA
PERSONENI, et al has qualified under the criteria established by the Board
of Supervisors to come under the provisions of the Williamson Act.

NOW, THEREFORE, BE IT RESOLVED that the Board of Supervisors approves the Nevada County Agricultural Preserve Contract entered into on the ____24th__day of February, 1976, executed by PHILIP L. PERSONENI and JOHANNA PERSONENI, et al and authorizes the Chairman of the Board to sign said contract on behalf of the County.

PASSED AND ADOPTED by the Board o	f Supervi	isors of t	the County of Neva	da at a regular
meeting of said Board, held on the	24th	day of _	February	, 19 <u>76</u> ,
by the following vote of said Board:				
ATTEST:	Ayes:	Supervisors	Ralph Buchanan, Robert Mike McKee, Eric W. R	
THEO. A. KOHLER, Jr. County Clerk and ex-officio Clerk of the Board of Supervisors	Noes: Absent:			
By Deputy Clerk				
THE FOREGOING INSTRUMENT IS A CORRECT COPY OF THE ORIGINAL Sea #76-4:	7	DATE	COPIES SI	ENT TO

ATTEST: FEB27 1976

THEO A. KOHLL

County Clerk and exerticle Clerk,

Board of Super Isons

COUNTY OF NEVADA

ON FILE IN THIS OFFICE

*				
*				
Company of the compan	an an abandaphic Mt. Life and an analysis	and the consumers of		
e Type				
	e Type	e Type	e Type	e Type

NEVADA COUNTY AGRICULTURAL PRESERVE CONTRACT

	THIS	CONTRACT,	made an	d enter	ed into	this	24	th		
day	of _	February	, 19	76 , by	and be	tween	the (COUNTY	OF,	
NEV	ADA, â	political	subdivi	sion of	the St	ate of	f Cali	ifornia	١,	
here Fran	einaft nces Ga	er referred tes, Philip P	ersoneni,	"County" Jr. and L ereinaf	inda Mil	ler				neni,
to a	ıs "Ow	ner".								

RECITALS

WHEREAS, both Owner and County desire to limit the use of the subject property to agricultural and compatible uses in order to preserve a maximum amount of agricultural land, to conserve the State's economic resources, to maintain the agricultural economy, and to assure a food supply for future residents, to discourage premature and unnecessary conversion of agricultural land to other than agricultural uses, recognizing that such land has public value and constitutes an important physical, social, aesthetic and economic asset to the County; and

WHEREAS, the placement of the subject property in an agricultural preserve and the execution and approval of this Contract is a determination that the highest and best use of the subject property during the term of the Contract or any

renewal thereof is for agricultural and compatible uses, all as hereinafter defined; and

WHEREAS, Owner and County intend the terms, conditions and restrictions of this Contract to be substantially similar to those required for contracts by the California Land Conservation Act of 1965 (as amended), and intend that this Contract shall constitute an "enforceable restriction" as that term is defined and used in California Revenue and Taxation Code Section 402.1, 422, 423, and 1815.7. Definitions contained in Section 421 of the Revenue and Taxation Code, as they now read, may be hereinafter amended as applicable.

NOW, THEREFORE, both Owner and County in consideration of the mutual promises, covenants and conditions herein contained and the substantial public benefits to be derived therefrom, do hereby agree as follows:

1. Contract made pursuant to Land Conservation Act and Resolution 75-93 of the Board of Supervisors of the County of Nevada. This contract is made and entered into pursuant to the California Land Conservation Act of 1965 (Chapter 7 of Part 1 of Division 1 of Title 5 of the California Government Code, commencing with Section 51200), as amended, and is subject to all the provisions of said Act as are herein incorporated by reference, including any subsequent amendments thereto. This contract is also made and entered into pursuant to Resolution 75-93 of the Board of Supervisors of the County of Nevada, and is subject to all the provisions of said Resolution as are herein incorporated by reference, including any subsequent amendments thereto.

- 2. Consideration and Waiver of Payment. Owner shall not receive any payment from County in consideration of the obligations imposed under this Contract, it be recognized and agreed that the consideration for the execution of this Contract is the substantial public benefit to be derived therefrom, and the advantage that may accure to Owner as a result of the effect upon the assessed value of the property contained herein.
 - 3. Restriction on Use of Property. During the term of this Contract, and any and all renewals thereof, the property described in Exhibit "A" shall not be used by Owner, or Owners successors in interest, for any purpose other than uses allowed in the zoning district in which the property is located.
 - 4. Term of Contract. This Contract shall have an initial term of no less than ten (10) years, commencing as of the first day of January next succeeding the date of execution. This Contract shall be automatically renewed on each succeeding January 1st, which shall be deemed to be the annual renewal date of this Contract, and upon each such renewal, one (1) additional year shall be automatically added to the initial term, hereof, unless notice of non-renewal is given as provided in Paragraph 5 hereof.
- 5. Notice of Non-Renewal. (a). If either party desires in any year not to renew this Contract, that party shall serve written notice of non-renewal of the contract upon the other party in advance of the annual renewal date of this Contract. Unless such written notice of non-renewal is served by the

landowner at least ninety (90) days prior to the renewal date, this Contract shall be considered renewed as provided in parpagraph 4 above. (b). In the event County shall serve written notice of non-renewal of this Contract, the Owner, within ten (10) days after receipt thereof, may submit to County a written protest of such non-renewal. County may, at its discretion, at any time prior to the next following renewal date thereafter, withdraw such notice of non-renewal and in such event this Contract shall continue as if no such notice of non-renewal had been submitted. (c). A written notice of non-renewal submitted by Owner shall relate to the entire property described in Exhibit "A" hereto, except that Owner may make application to the Board of Supervisors of County for permission to submit a notice of non-renewal in relation to only a portion of said estate property, and if such permission is granted, said written notice of non-renewal may relate to such portion of said entire property. (d). If either party serves written notice of non-renewal in any year within the time limits of (a) above, this Contract shall remain in effect for the balance of the period remaining since the original execution or the last renewal of this Contract, as the case may be.

6. Assessment. On each assessment year, commencing with the first assessment year following execution of this Contract and continuing until notice of non-renewal shall be given by either of the parties hereto pursuant to the provisions of Paragraph 5 hereof, the Nevada County Assessor

its market value over the balance of the term of the contract by the annual present worth factor; provided, however, that this paragraph shall be subject to the right of the State of California to provide for other methods for the assessment of the subject property either before or after notice of non-renewal through appropriate legislation and in the event the State of California shall adopt such legislation, then and in that event, it is agreed and understood that the Nevada County Assessor shall assess the subject property in accordance with such legislation and any amendments thereto.

It is further agreed and understood that this paragraph shall not limit, abridge or restrict the provisions of Paragraph 10 hereof, providing for assessment of the subject property in connection with the cancellation of this Contract, pursuant to the provisions thereof.

7. Automatic Termination by Eminent Domain. Upon the filling of any action in eminent domain for the condemnation of the fee title of any land described herein, or of less than a fee interest which will prevent said land being used for any authorized agricultural use, or compatible use, or upon the acquisition in lieu of condemnation of the fee title of any land described herein or such acquisition of less than a fee interest which will prevent the land being used for authorized use, this Contract is null and void upon such filing or acquisition as to the portion of the land described herein so taken or acquired, and the

condemning agency shall proceed as if this Contract never existed.

Annexation. This Contract shall be transferred from County to any succeeding City or County acquiring jurisdiction over the subject property in the manner provided for in Section 51243 of the California Government Code. On the completion of annexation proceedings by a City, that City shall succeed to all rights, duties and powers of the County under this Contract for that portion of the subject property annexed to the City, unless the subject property was within one (1) mile of the annexing City on the date of execution of this Contract, and the City had, pursuant to California Government Code Section 51243.5, previously filed its resolution protesting the execution of this Contract. If such resolution had been filed by the City, then upon annexation the City may exercise its option not to succeed to this Contract and this Contract shall become null and void as to that portion of the subject property annexed by the City. Likewise, in such event Owner shall not be required to pay the cancellation fee provided for in Paragraph 10 of this Contract, unless Owner had a right to object to the annexation pursuant to Section 35009 and 35009.1 of the California Government Code and failed to do so, in which event the Owner shall be required to pay said cancellation fee in the manner provided for in Paragraph 10 of this Contract.

- 9. Contract Subject to Exercise of Police Power.

 Nothing in this Contract shall limit or supercede the planning, zoning, health, safety and other police powers of the County, and the right of the County to exercise such powers with regard to the subject property.
- 10. Cancellation. This Contract may not be cancelled by either Owner or County acting unilaterally or by mutual agreement of the parties, except following notice and hearing thereon conducted in the manner provided by Section 51282 and following of the California Government Code and a finding by the Nevada County Board of Supervisors that such cancellation is consistent with the purposes of the California Land Conservation Act, Resolution 75-93 of the Board of Supervisors of the County of Nevada, and is in the public interest.

It is understood that the existence of an opportunity for another use of the said real property shall not be sufficient reason for the cancellation of this Contract.

A potential alternative use of the land may be considered only if there is no proximate, non-contracted land suitable for the use to which it is proposed this land be put.

Likewise, the uneconomic character of a particular existing agricultural use shall not be sufficient reason for cancellation of the Contract, and the uneconomic character of the existing use will be considered only if there is no other reasonable or comparable agricultural use to which the land may be put.

As part of any application by landowner for the cancellation of this Contract, Owner shall acknowledge his readiness and willingness to pay to the County Treasurer, as a cancellation of the Contract fee, for each and every year this Agreement has been in effect, plus a compounded interest component to be determined by an announced rate which has the same yield rate for long term United States Government Bonds as published by the Federal Reserve Board for each year, rounded to the nearest one-quarter percent or an amount equal to fifty percent (50%) of the cancellation valuation of the property, pursuant to Chapter 7, Article 5, Paragraphs 51283 and 51283.3 of the California Government Code, whichever is greater. Collection and distribution of the cancellation fee shall likewise be carried out in the same manner as specified by Section 51283 (d) and County shall have all lien rights as provided by Section 51283 of the California Government Code for the recovery of said cancellation fee.

Upon tentative approval of County for the cancellation of this Contract, a certificate in the form as provided in Government Code Section 51283.3 shall be recorded with the County Recorder of the County of Nevada.

The following actions shall cause the Board of Supervisors to issue immediate notice of public hearing for consideration of cancellation of the contract:

(A) Any modification of the boundaries of the land described in the contract.

- (B) Notification from the County Resource Conservation

 District that the owner of the land under contract

 has not performed within the time frame of the

 conservation plan included in the application for

 contract.
- (C) Failure of the applicant to show an annual gross profit of \$3,000.00 derived from agricultural production on the property.
- 11. Automatic Termination. If it should be finally determined by Judicial proceeding that this Contract does not constitute an enforceable restriction within the meaning of California Revenue and Taxation Code, except for an unenforceability arising out of the non-renewal of this Contract, for any tax year during the term of this Contract or any renewals thereof, then and in that event this Contract shall be null and void, and without further effect, and the property subject to this Contract shall be from that time fee from any restriction whatsoever under this Contract.
- or authorization (whether oral or written) by Owner or his successors in interest which would permit use of the above-described land contrary to the terms of this Contract, or the provisions of Exhibit "A" hereof, may be declared void by the County's Board of Supervisors; such declaration or the terms and provisions of this Contract may be enforced by County by an action filed in the Superior Court of the County for the purpose of compelling compliances or restraining breach thereof. It is understood and agreed that the enforcement

proceedings provided in this Contract are not exclusive and both the Owner and County may pursue their legal and equitable remedies.

- County harmless from any demand, claim, cause of action or action for damages involving the Owner's interest or rights in and to the real property described herein. Person or persons signing this Contract represent that they are Owners of the real property entitled to and possessing the authority to enter into this Contract and to bind the real property in accordance with this Contract.
- 14. Costs of Litigation. In case the County shall, without any fault on its party, be made a party to any litigation commenced by or against Owner, the Owner shall and will pay all costs together with reasonable attorney's fees incurred by or imposed upon County by or in connection with such litigation; further, Owner shall and will pay all costs and reasonable attorney's fees which may be incurred or paid by County in enforcing the convenants and agreements of this Contract.
- 15. Severability. It is understood and agreed by the parties hereto that if any of these provisions shall contravene or be invalid under any law, such contravention of invalidity shall not invalidate the whole Contract, but it shall be construed as if not containing the particular provision or provisions held to be invalid, and the rights and obligations of the parties hereto shall be construed and enforced accordingly.

- 16. Successors in Interest. This Contract shall constitute a covenant running with the land herein described, and shall be binding upon and insure to the benefit of the heirs, successors and assigns of the parties hereto. This Contract may be enforced by either party or by any owner of land within the same agricultural preserve which is subject to a similar Contract. The land under this Contract cannot be subdivided into smaller parcels, but the land covered by the Contract may be sold in total.
- 17. Assessment Information. Owner agrees to provide County, upon request, with all information concerning Owners agricultural activities upon the subject property, including income derived, capital expenditures and expenses incurred in the course of Owner's agricultural pursuits in relation to the subject property. Said information will be necessary to implement the assessment process, pursuant to the California Land Conservation Act of 1965 (as amended), and said information shall be, at the request of the County, verified by a public accountant, without expense to County.

IN	WITNE	SS WHEREO	F, 0	wner	and	Count	y have	here	unto
executed	l this	Contract	the	day	and	year	first	above	written.

OWNER(S) Philip L Personeni	-
Jakanno Personeni	
Philip & Personene	h.
Frances Stated	
Sindu An. Miller	
,	

COUNTY OF NEVADA, a political subdivision of the State of California

CHAIRMAN of its Board of
Supervisors

ATTEST:

COUNTY CLERK of the County of Nevada, State of California and Ex-Officio Clerk of its Board of Supervisors

SUBROGATION

We, the undersigned, trust deed or other encumbrance holders, do hereby agree to, and agree to be bound by, the terms of this Contract.

NAME			OF	INTEREST	OF	ENCUMBRANCE	
		george County Spring Street, and a street, a					
		Exemple distribution in the second se					
The state of the s							

AND WHEN RECORDED MAIL TO NEYANA ECHIPTIK, CALIFORINA L. 101. Tituay Springs SPACE ABOVE THIS LINE FOR RECORDER'S USE Grant Deed FOR A VALUABLE CONSIDERATION, receipt of which is hereby acknowledged, PHILIP L. PERSONENI and JOHANNA PERSONENI, his wife, hereby GRANT(S) to PHILIP L. PERSONENI, JR., FRANCES GATES, and LINDA MILLER, the following described real property in the . State of California: County of Navada The East Half of the Northeast quarter (E1/2 of NE)+) and the Northeast quarter of the Southeast quarter (NE% of SE%) of Section 15; and the Northwest quarter (NW%) and the South half of the Northeast quarter of Section 14, all in Township 16 North, Range 7 East, M.D. B. & M. EXCEPTING AND RESERVING all of the part of said lands and premises particularly described in that certain deed from Herbert C. Black et ux, to George Collier et al, dated February 23rd, 1911, and recorded on the 17th day of March, 1911, in the Office of the County Recorder of the County of Nevada, State of California, in Book 111 of Deeds at page 399, to which record reference is hereby made for all purposes. ALSO EXCEPTING THEREFROM all portions of said property which have heretofore been sold. 144 DOD 114 DOD STATE OF CALIFORNIA COUNTY OF__ Nevada August 31,1973 _before me, the undersigned, a Notary Public in and for said State, personally appeared Philip L. Personeni and Johanna Personeni, his wife, to be the person S whose nameS subscribed to the within instrument and acknowledged that they executed WITNESS my hand and official seal. COROTHY J. AYRES NOTARY PUBLIC-CALIFORNIA

OULICIAIL DEED

FOR VALUABLE CONSIDERATION, receipt whereof is hereby acknowledged, Louis M. Personeni, of the County of Nevada, State of California, does hereby remise, release, and quitclaim to Phillip L. Personeni and Johanna Personeni, his wife, of the same place, in joint tenancy, all that certain real property situate in the County of Nevada, State of California, described as follows:

PARCEL NO. 1: The Northeast one-quarter of the Southwest one-quarter (NEL of SWL); the North one-half of the Southeast one-quarter (NL of SEL); the South one-half of the Southeast one-quarter (SL of SEL), and the Southeast one-quarter of the Southwest one-quarter (SEL of SWL) of Section Seven (7), Township Sixteen (16) North, Range Eight (8) East, M.D.M., more particularly described as follows, to-wit:

Commencing at the southeast corner of said Section 7, Township and Hange aforesaid, thence with true bearings, along the southerly boundary of said Section 7, South 89° 05° 40° West 2641.43 feet to the South one-quarter section corner, thereof; thence, South 89° 00° 20° West 1318.80 feet to the Southwest corner of the Southwest quarter of the Southwest quarter; thence, along the Westerly line of said Southeast quarter of Southwest quarter, North 1° 00° 52° West 1317.39 feet to the Northwest corner thereof, identical with the southwest corner of the said Northeast quarter of the Southwest quarter; thence, along the westerly line, thereof North 1° 00° 52° West 1317.39 feet to the Northwest corner thereof, thence, along the Northerly line, thereof, North 88° 53° 15° East, 1278.01 feet to the Northeast corner thereof, identical with the Northwest corner of the said North half of the Southeast quarter; thence along the Northeast corner thereof, identical with the East one-quarter section corner of said section 7; thence, along the East line of said Section 7, identical with the east lines of said North half of Southeast quarter and South half of Southeast quarter, South 1° 17° 40° East 2647.05 feet to the place of beginning, containing 239.64 acres, more or less.

EXCEPTING THEREFROM, as to the portion thereof included in the description of that certain 80 acre tract of land conveyed by the deed dated February 9, 1948, recorded March 4, 1948, in Book "126" of Official Records, page 343, executed by the Crocker First National Bank of San Francisco, the duly appointed, qualified and acting Executor of the Last Will and Testament of J. E. Taylor, sometimes known as Joseph E. Taylor, deceased, to Phil Personeni and Johanna Personeni, the following:

- (a) A two-thirds (2/3rds) interest in and to the minerals as conveyed by the deed dated October 15, 1915, recorded October 29, 1915, in Book "122" of Deeds, at page 276, executed by Joseph Earl Taylor, to Charles H. Taylor and Edward F. Taylor.
- (b) The mineral, ore and metal under said property with the right to extract the same and with the right of ingress and egress for the purpose of prospecting for and extracting said mineral, ore and metal, together with a reservation of enough of the surface of said property as may be reasonably necessary for the proper and convenient prospecting for or extracting of said mineral, ore and metal; provided, however, that any exercise of said reserved right to prospect for and/or extract any mineral ore and/or metal shall be subject to and upon the condition that if in and about the exercise of any of the aforesaid rights so reserved, any growing crop upon any of the real property aforesaid shall be damaged or destroyed, then and in that event the person or persons so exercising said reserved rights shall pay to the owner or owners of such growing crop the actual value thereof; and provided, further, that in or about the exercise of any of the rights hereinbefore reserved, no building at any time located upon any of said real property shall be damaged or destroyed by the person or persons so exercising said reserved rights, as reserved in the deed dated February 9, 1948, recorded March 4, 1948, executed by the Grocker First National Bank of San Francisco, the duly appointed, qualified and acting Executor of the Last Will and Testament of J. E. Taylor, sometimes known as Joseph E. Taylor, deceased, to Phil Personeri et ux.

PARCEL NO. 2: The Lots numbered One (1) and Two (2) of the Northwest one-quarter; and the East one-half of the Northwest one-quarter of Section 7, Township 16 North, Range & East, M.D.B. & M.

EXCEPTING THEREFROM, as to the portion of said East half of Northwest quarter included in the description of that certain 80 acre tract of land

conveyed by the deed dated February 9, 1948, reforded March 4, 1948, in Book "126" of Official Records, page 343, executed by the Crocker First National Bank of San Francisco, the duly appointed, qualified and acting Executor of the Last Will and Testament of J. E. Taylor, sometimes known as Joseph E. Taylor, deceased, to Phil Personeni and Johanna Personeni, the following:

(a) A two-thirds (2/3rds) interest in and to the minerals as conveyed by the deed dated October 15, 1915, recorded October 29, 1915, in Book "122" of Deeds, at page 276, executed by Joseph Earl Taylor, to Charles H. Taylor and Edward F. Taylor.

(b) The mineral, ore and metal under said property with the right to extract the same and with the right of ingress and egress for the purpose of prospecting for and extracting said mineral, ore and metal, together with a reservation of enough of the surface of said property as may be reasonably necessary for the proper and convenient prospecting for or extracting of said mineral, ore and metal; provided, however, that any exercise of said reserved right to prospect for and/or extract any mineral, ore and/or metal shall be subject to and upon the condition that if in and about the exercise of any of the aforesaid rights so reserved, any growing crop upon any of the real property aforesaid shall be damaged or destroyed, then and in that event the person or persons so exercising said reserved rights shall pay to the owner or owners of such growing crop the actual value thereof; and provided, further, that in or about the exercise of any of the rights hereinbefore reserved, no building at any time located upon any of said real property shall be damaged or destroyed by the person or persons so exercising said reserved rights, as reserved in the deed dated February 9, 1943, recorded March 4, 1943, executed by the Crocker First National Bank of San Francisco, the duly appointed, qualified and acting Executor of the Last Will and Testament of J. E. Taylor, sometimes known as Joseph E. Taylor, deceased, to the vestees herein.

PARCEL NO. 3: The North one-half of the Northeast one-quarter (No of NE+) of Section Eleven (11), Township Sixteen (16) North, Range Seven (7) East, Mount Diablo Base and Meridian.

PARCEL NO. 4: The South one-half of the Northeast one-quarter (S1 of NE1) of Section Fourteen (14), and the Northeast one-quarter of the Southeast one-quarter (NE1 of SE1) of Section Fifteen (15), Township Sixteen (16) North, Range Seven (7) East, Mount Diablo Base and Meridian.

PARCEL NO. 5: The Northwest one-quarter (NW#) of Section Fourteen (14) and the East one-half of the Northeast one-quarter (E_2^1 of NE $_2^1$) of Section Fifteen (15), Township Sixteen (16) North, Range Seven (7) East, Mount Diablo Base and Meridian.

EXCEPTING THEREFROM all that portion of said Parcel No. 5 conveyed by the deed dated March 23, 1911, recorded March 17, 1911, in Book "111" of Deeds, page 399, Nevada County Records, executed by Herbert C. Black and Ida M. Black, his wife, to George Collier, described as follows:

Bounded on the North by lands of Novey, Henry J. Witter and the Green Ranch; on the East and Southeast by the County Road, and on the West and Southwest by the County Road, being a portion of the North one-half of the Northwest one-quarter (N½ of NW¼) of Section 14 and a portion of the North one-half of the Northeast one-quarter (N½ of NE½) of Section 15, Township 16 North, Range 7 East, M.D.B. & M., containing about 24 acres, more or less.

Dated: April 16, 1951.

OFFICIAL RECORDS
RECORDED AT REQUEST OF
INTER-COUNTY TITLE CO.

APR 27 1951

ATELIMIN. FAST/LOCLOCK AM.

NEVADA COUNTY, CALIFORNIA

FESS 3.00 June 6 Mottel

1387, Louis Mr Personen

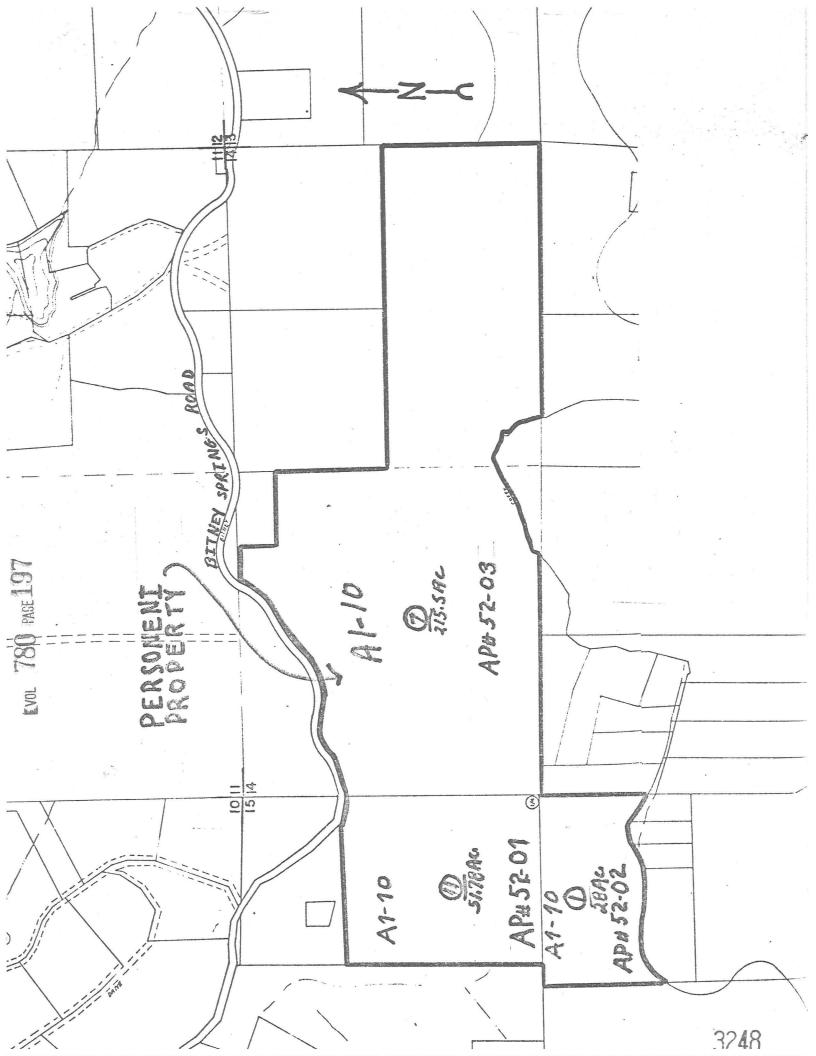
State of California) ss County of Nevada)

Cassettari, a Kotary Public in and for the County of Nevada, State of California, residing therein, duly commissioned and sworn, personally appeared Louis II. Personeni known to me to be the person whose name is subscribed to the within instrument, and acknowledged to me that he executed the same.

IN MINESS MERREOF I have hereunto set my hand and affixed my official seal in the County of Mevada the day and year in this certificate first above written.

Notary polic in and for the County of Levada, State of California.

EVOL 7780 PAGE 196





RESOLUTION No. 88-36

OF THE BOARD OF SUPERVISORS OF THE COUNTY OF NEVADA

A RESOLUTION OF THE BOARD OF SUPERVISORS OF THE COUNTY OF NEVADA ESTABLISHING RULES AND REGULATIONS FOR EFFECT-UATION OF THE CALIFORNIA LAND CONSERVATION ACT OF 1965 (KNOWN AS THE WILLIAMSON ACT)

WHEREAS, the California Iand Conservation Act of 1965 authorizes the establishment of agricultural preserves under Section 51200 et seq of the Government Code of the State of California; and

WHEREAS, the Board of Supervisors of the County of Nevada finds that there are areas of the County where there are located lands which are worthy of being preserved for agricultural, public recreation or open space uses, and uses compatible therewith, and which are zoned to limit the use of the land to those uses: and

WHEREAS, it is the desire of the Board of Supervisors to establish criteria and procedures for the creation of agricultural preserves, and for the limitation of use of land for agricultural pursuits and compatible uses pursuant to Section 51231 of said Government Code; and

WHEREAS, the Board of Supervisors has determined that agricultural preserves may include land devoted to agriculture, public recreation, open space and land uses compatible therewith;

WHEREAS, for the purpose of this resolution, agricultural uses shall be interpreted to be uses of land for the purpose of producing plant and animal products produced in this State for commercial purposes, excluding timber and Christmas trees; public recreational uses shall be as defined herein; and open space uses shall be as defined herein; and

WHERE, it is the intent of the Board of Supervisors to utilize the Land Conservation Act of 1965, as amended, to provide financial relief to the owners of land within the County, which land is utilized and maintained for the production of plant or animal products, public recreational use, or open space use, and uses compatible therewith; and

WHEREAS, the Board of Supervisors does find that agricultural preserves containing less than 100 acres are necessary due to the unique characteristics of agricultural enterprises in the County, and because of the particular nature of properties suitable for preservation for public recreational and open space uses; and

WHEREAS, in exchange for the financial relief afforded to properties under contract, the Board of Supervisors intends that parcels covered by

contract not be further subdivided unless the subdivision is clearly provided for in the contract, and that the land use for which the preserve was established be maintained for the life of the contract.

IT IS HEREBY RESOLVED by the Board of Supervisors of the County of Nevada, as follows:

SECTION I. Definitions

AGRICULTURAL PRESERVE. An area which is contractually restricted to agricultural, public recreation or open space uses. Such preserves shall be established for the purpose of subsequently placing a prohibition on the subdivision of any parcel or parcels under contract, and placing restrictions upon the use of land within them, pursuant to the purposes of this resolution. Such preserve may also be established even if it contains no prime agricultural land, provided that the land within the preserve is subsequently restricted to agricultural, recreational, open space and compatible uses.

<u>AGRICULTURAL USE</u>. The use of land for the purpose of producing plant and animal products in this State for commercial purposes, excluding timber and Christnas trees.

<u>CANCELIATION</u>. The nullification of a contract by agreement of the parties under a cancellation clause contained in the contract; a remedy whereby a court of equity in exceptional cases exercises its jurisdiction to decree the surrender and cancellation of written instruments.

 $\underline{\text{CANCELLATION CLAUSE.}}$ The provision in a contract for the termination thereof by one of the parties.

 $\underline{\text{CANCELIATION VALUATION.}}$ Full cash value of land, as though it were free of contractual restrictions.

COMMISSION. The Nevada County Agricultural Advisory Commission shall serve as an advisory board to the Board of Supervisors on applications for agricultural preserves and other matters relating thereto, and shall replace the Nevada County Iand Conservation Act Advisory Board which is hereby eliminated by action of this resolution.

COMPATIBLE USE. The use of land for agricultural, recreational, and open space uses as defined herein. Compatible uses include such land uses as deemed necessary to support agricultural, recreational, or open space uses, as those uses are provided for within the provisions of the zoning district in which the property being considered is located. Land within any agricultural preserve shall be zoned either "AE" Agricultural Exclusive, "A1" General Agriculture or "FR" Forest and Recreation, and any site plan approval or use permit applied for on lands within an agricultural preserve shall be evaluated on the basis of whether the use is necessary to carry-out the agricultural, recreational, or open space use of the property.

GROSS PROFIT. The excess of the selling price over the cost price without deducting expenses of resale and other costs of doing business.

<u>OPEN SPACE USE.</u> The use or maintenance of land in such a manner as to preserve its natural characteristics, beauty or openness for the benefit and enjoyment of the public, or to provide essential habitat for wildlife, if such land is within (1) a scenic highway corridor designated by the State Department of Transportation as an official county scenic highway, (2) a wildlife habitat area recommended by the State Department of Fish and Game as an area of great importance for the protection or enhancement of the wildlife resources of the state, or (3) a managed wetland area which has been maintained for at least three consecutive years as a water fowl hunting preserve or game refuge, or for agricultural purposes.

<u>RECREATIONAL USE</u>. The use of land by the public, with or without charge, for any of the following: walking, hiking, picnicking, camping, swimming, boating, fishing, hunting, or other outdoor games or sports for which facilities are provided for public participation. Any fee charged for the recreational use of land as defined here shall be a reasonable amount and shall not have the effect of unduly limiting its use by the public.

RESOURCE CONSERVATION AND AGRICULTURAL PRODUCTION PLAN. A plan which outlines the land resource management and agricultural production program required to bring the property proposed for an agricultural preserve into compliance with good management practices and full agricultural production to the extent of its capability as determined by the Agricultural Advisory Commission. The plan may be prepared by the Nevada County Resource Conservation District and Soil Conservation Service or the Farm Advisor and shall be submitted with the application for an agricultural preserve for agricultural uses.

SECTION II. Criteria for Applications for Agricultural Uses

The following criteria shall be used in the evaluation of contracts for agricultural uses under the Williamson Act:

- Land proposed for an agricultural preserve shall be designated on the Nevada County General Plan for Estate, Rural, Rural Low Density, or Forest and shall be zoned "AE" Agricultural Exclusive, "A1" General Agricultural or "FR" Forest and Recreation, which zoning districts will restrict the use of the land to agriculture and uses compatible therewith.
- 2. The minimum acreage to be considered for an agricultural preserve shall be the same as the minimum parcel size required in the zoning district in which the property is located, except that legally-established non-conforming parcels of a lesser size will be considered if findings can be made that the parcel is adequate in size to accommodate the commercial agricultural operation included in the contract without adverse impacts on adjoining properties.

The land area of adjoining property owned by the applicant but zoned "TPZ" Timberland Preserve Zone may be computed to meet the minimum parcel size required under this criteria.

- There shall be a capital outlay for agricultural improvements. livestock, plant material, and animal and crop enhancement products in the minimum total sum of \$15,000. Capital outlay may not include the cost of residential structures and accessory buildings, roads not required for conduct of the agricultural operation, land costs, or equipment, but may include, but not be limited to, site preparation associated with the agricultural operation, fencing, ditching, ponds, barns, agricultural storage buildings, irrigation piping, corrals, loading chutes, gates and cattle crossings. Value applied shall be demonstrated by actual purchase receipts, an appraisal performed by a qualified farm appraiser (at the expense of the applicant), or by an estimate of replacement value prepared by the Nevada County Farm Advisor, the Soil Conservation Service, and Nevada County Resource Conservation District (at the expense of the applicant). The Agricultural Advisory Committee shall choose whichever of these methods it deems to be most effective in providing substantiation of capital outlay, and it shall be used only when the applicant is unable to document such capital outlay.
- 4. There shall be a minimum of \$3,000.00 of annual gross profit from agricultural production on the parcel or parcels described in the contract. Prior to making the application for contract, the property shall show a minimum of \$3,000.00 annual gross profit from agricultural production on the subject property in at least two of the three years prior to the application. The amount of the gross profit shall be substantiated by the applicant in a manner acceptable to the Commission, and substantiation shall be accompanied by a statement from the applicant, notarized and filed under penalty of perjury, that the information is correct and that the income was received from agricultural production on the property covered by the application.

As an alternative to demonstrating annual gross profit in at least two of the three years prior to the application, the plan required by Section II.5 may include a time frame in which the applicant will begin to show \$3,000.00 annual gross profit. Failure to perform in accordance with the provisions of the plan shall cause the Commission to recommend to the Board of Supervisors that the contract be cancelled. In reviewing the plan, the Commission shall determine whether the proposed time frame demonstrates the applicant's intent to conduct a true commercial agricultural operation in a reasonable period of time based on the type of operation proposed.

5. An applicant for consideration under the provisions of this resolution shall have obtained from the Nevada County Resource Conservation District and Soil Conservation Service, or the Farm Advisor, a conservation and agricultural production plan to which he has agreed and which he will conscientiously follow. The plan shall include a time frame in which the property will be brought to its full agricultural production capability, and, if required pursuant to Section II.4 above, the plan shall include a time frame in which the property will be earning \$3,000.00 annual gross profit.

Performance as provided for in the plan shall be evaluated by the Soil Conservation Service, Nevada County Resource Conservation District, and Farm Advisor, at least every two years. Failure to conscientiously perform as outlined in the plan may cause the Commission to recommend to the Board of Supervisors that the contract be cancelled.

SECTION III. Criteria for Applications for Open Space Uses

The following criteria shall be used in the evaluation of contracts for open space uses under the Williamson Act:

- Land proposed for an agricultural preserve for preservation of open space, as defined herein, shall be zoned in a manner which clearly defines the nature of the open space and restricts the land use to protect the particular resource. If restrictive zoning is not in place at the time of application, a petition for rezoning shall accompany the contract application, and the rezoning shall be approved before a contract can be entered into.
- 2. An applicant shall have obtained from the Nevada County Resource Conservation District and Soil Conservation Service a plan which clearly outlines the conservation and resource management program in effect, or to be implemented within a specific time frame for the property under consideration. If the property is intended to provide essential habitat for wildlife or is a managed wetland area, the plan shall have been approved by the State Department of Fish and Game which shall also provide a statement indicating that the property provides important protection for the protection and enhancement of the wildlife resources of the state.
- There shall be no minimum parcel size for properties to be considered for preservation of open space as defined herein.

SECTION IV. Criteria for Applications for Recreational Uses

The following criteria shall be used in the evaluation of contracts for recreational uses under the Williamson Act:

- Iand proposed for an agricultural preserve for public recreational uses, as defined herein, shall be located in a zoning district which allows the existing or proposed public recreational use.
- If required by the zoning district in which the property is located, the application shall be accompanied by a statement of

legal non-conforming status or a site plan or conditional use permit approval indicating that the existing or proposed public recreational use is consistent with county zoning regulations.

- 3. An applicant shall have obtained from the Nevada County Resource Conservation District and Soil Conservation Service a plan which clearly outlines the conservation and resource management program in effect, or to be implemented, for the property under consideration. If all appropriate best management practices are not in effect at the time of application, the plan shall include a time frame in which all measures will be in place.
- There shall be no minimum parcel size for properties to be considered for public recreational uses.

SECTION V. Procedures

The following is established as procedure for application for an agricultural preserve under the provisions of the Land Conservation Act of 1965 and this resolution:

- The Nevada County Agricultural Advisory Commission shall serve as the advisory board to the Board of Supervisors on all applications for agricultural preserves and matters relating thereto.
- Landowners shall file complete applications for contracts with the Nevada County Planning Department upon forms provided by that department.
- 3. Each application forms shall be accompanied by:
 - A non-refundable filing fee as established by the latest fee schedule adopted by the Board of Supervisors;
 - b. For applications for contracts for agricultural uses, a Resource Conservation and Agricultural Production Plan as defined herein;
 - For applications for open space and public recreational uses, a conservation and resource management plan pursuant to Section III.2 or IV.3;
 - d. All other information which may be required on the application form last approved for use by the Agricultural Advisory Commission.
- 4. After a complete application is received and reviewed for compliance, a receipt for same shall be issued. Within 10 dall from the date of the receipt, the Planning Department shall circulate a copy of all material received in the application to the following departments with a memorandum requesting comments relative to compliance with criteria established by this resolution and any other consideration:

- (A) Nevada County Agricultural Commissioner
- (B) Nevada County Assessor
- (C) Nevada County Farm Advisor
- (D) Nevada County Resource Conservation District
- (E) Nevada County Local Agency Formation Commission
- (F) Every city and county within one mile of the boundaries of the proposed preserve
- (G) Any other agency which can aid the Agricultural Advisory Commission in evaluating the application.
- (H) School, fire or other special districts.
- 5. Within sixty (60) days from the date of receipt of the request for comments, the Planning Department shall receive comments from any interested agency and shall set the application for public hearing before the Agricultural Advisory Commission. The notice of public hearing outlining the content of the application for preserve and time and place for public hearing shall be published once in a newspaper of general circulation published within the County at least ten (10) days prior to the hearing.
- 6. Prior to the public hearing, the Planning Department shall prepare a report to the Agricultural Advisory Commission including all comments received from interested agencies and a statement that the proposed preserve is consistent or inconsistent with the adopted Nevada County General Plan and the purpose and intent of this resolution.
- 7. Upon conclusion of the public hearing, which may be continued from time to time, the Agricultural Advisory Commission shall, by a majority vote of the members present, recommend to the Board of Supervisors that the application for agricultural preserve be granted or denied.
- 8. Upon action by the Agricultural Advisory Commission, the application and Commission recommendation shall be set for consideration by the Board of Supervisors. The Board of Supervisors may hold a public hearing on the matter with notification as outlined in Paragraph 5 if it desires.
- 9. At least thirty (30) days prior to the date the Board of Supervisors will consider the application and recommendation, the Clerk of the Board of Supervisors shall give written notice to any city within the county of its intention to consider a contract which includes land within one mile of the exterior boundaries of that city. If such files with the Nevada County Local Agency Formation Commission a resolution protesting the execution of a

contract which includes land within one mile of the exterior boundaries of the city, and that Commission, following a hearing, upholds the protest upon a finding that the contract is inconsistent with publicly desirable future use and control of the land in question, then, should the Board of Supervisors execute such a contract, the city shall have the option of not succeeding to the contract upon the land to the city.

- 10. Upon conclusion of the hearing or public hearing on the application and Agricultural Advisory Commission recommendation, the Board of Supervisors may, by majority vote of its membership, adopt a resolution establishing all or any part of the land covered by the application in an agricultural preserve. The resolution may include the rules pertaining to the regulation of the land within the preserve. A contract between the Board of Supervisors and the landowner may follow adoption of a resolution. The contract shall provide for maintenance of the land in compliance with the criteria established in this resolution, limit use of the land covered by the contract to agricultural uses, or uses which are compatible therewith, and recreational uses, open spaces shall prohibit the subdivision of any land under contract unless specifically allowed in the contract.
- 11. For a contract to be in effect for a March 1 lien date in any year, the application for contract must be filed by September 1 of the previous calendar year.

SECTION VI. Contracts

Contracts entered into by a landowner and the County of Nevada shall be provided for as follows:

- Each contract shall be for an initial term of no less than ten (10) years, and each contract shall provide that on the anniversary date of the contract, a year shall be added automatically unless notice of non-renewal is given.
- 2. If either the landowner or the County desires in any year not to renew a contract, that party shall serve written notice of nonrenewal of the contract upon the other party in advance of the annual renewal date of the contract. Unless such written notice is served by the landowner at least ninety (90) days prior to the renewal date, or by the County at least sixty (60) days prior to the renewal date, the contract shall be considered renewed.
- Upon receipt by the owner of a notice from the County of nonrenewal, the owner may make a written protest of the notice of non-renewal. The County may, at any time prior to the renewal date, withdraw the notice of non-renewal.
- If the County or landowner serves notice of intent not to renew in any year, the existing contract shall remain in effect for the

balance of the period remaining since the original executive or the last renewal of the contract, as the case may be.

- 5. No later than 20 days after the County enters into a contract with a landowner, the Clerk of the Board of Supervisors shall record with the County Recorder a copy of the contract which shall describe the land subject thereto, together with a map showing the location of the agricultural preserve. From and after the time of such recordation, such contract shall impart notice thereof to all persons.
- 6. No contract may be cancelled until after the County has held a public hearing giving notice of public hearing as provided in this resolution, any by mailing notice of public hearing to the owners of land under the contract, those owners of land within 300 feet of the exterior boundary of the land upon which the contract is proposed to be cancelled and any city whose limits are within one mile of the boundaries of the contracted property. The owner of any land located in the County may protest the cancellation to the Board of Supervisors.
- The County or landowner may bring any action in court necessary to enforce any contract including, but not limited to, an action to force the contract by specific performance or injunction.
- 8. The following actions shall cause the Board of Supervisors to issue immediate notice of public hearing for consideration of cancellation of the contract:
 - (A) Any modification of the boundaries of the land described in the contract unless subdivision is specifically provided for in the contract.
 - (B) Notification from the Soil Conservation Service, Nevada County Resource Conservation District, or Farm Advisor, that the owner of the land under contract has not performed within the time frame of the conservation plan included in the application for contract.
 - (C) Failure of the applicant to show an annual gross profit of \$3,000.00 derived from agricultural production on the property.
 - (D) Failure of the applicant to comply with the plan included in the application for contract or the site plan or use permit in effect for the land use.
- 9. The landowner may petition the Board of Supervisors for cancellation of any contract as to all or any part of the subject land. The Board of Supervisors may approve the cancellation of a contract only if they find:

- (A) That the cancellation is not inconsistent with the purpose of this resolution.
- (B) That the cancellation is in the public interest. The existence of an opportunity for another use of the land involved shall not be sufficient reason for the cancellation of a contract. A potential alternative use of the land may be considered only if there is no proximate, non-contracted land suitable for the use to which it is proposed the contracted land be put. The uneconomic character of an existing agricultural, recreational or open space use shall likewise not be sufficient reason for cancellation of the contract. The uneconomic character of the existing use may be considered only if there is no other reasonable or comparable agricultural, recreational or open space use to which the land may be put.
- 10. Prior to any action by the Board of Supervisors to cancel any contract, the County Assessor of the County shall determine the full cash value of the land as though it were free of contractual restriction. The Assessor shall certify that value to the Board of Supervisors as the cancellation valuation of the land for the purpose of determining the cancellation fee.
- 11. Prior to any action by the Board of Supervisors to cancel any contract, the Board shall determine and certify to the County Auditor the amount of the cancellation fee which the landowner must pay the County Treasurer as deferred taxes upon cancellation. That fee shall be an amount equal to fifty (50) percent of the cancellation valuation of the property; or, a sum equal to the tax savings for each and every year the contract has been in effect, plus a compounded interest component to be determined by an announced rate which has the same yield rate for long term United States Government Bonds as published by the Federal Reserve Board for each year, rounded to the nearest one-quarter percent, whichever is greater.
- 12. When deferred taxes are collected, they shall be transmitted to the County Treasurer.
- 13. Upon approval of the cancellation, the Clerk of the Board of Supervisors shall record in the office of the County Recorder a certificate which shall set forth the name of the owner of such land at the time the contract was cancelled with the amount of the cancellation fee certified by the Board of Supervisors as being due, the contingency of any waiver or deferment of payments, and a legal description of the property. From the date of recording of such certificate, the contract shall be finally cancelled and, to the extent the cancellation fee has not yet been paid, a lien shall be created and attached against the real property described therein and any other real property owned by the person named therein as the owner and located within the County. Such lien shall have the force, effect and priority of a judgment lien. In

no case shall the cancellation of a contract be final until the notice of cancellation is actually recorded.

- 14. If a contract covers more than one legally-established separate parcel under the same ownership at the time of the contract, those separate parcels may be sold separately if:
 - (A) Each of the parcels contains the minimum parcel size required by the zoning district in which the property is located;
 - (B) The original contract includes the provision that the separate parcels may be sold separately;
 - (C) It can be demonstrated to the satisfaction of the Agricultural Advisory Commission that:
 - (1) In the case of lands contracted for agricultural uses, each of the parcels to be sold, and the remaining parcel, each has received \$15,000 in capital outlay, is capable and has a new conservation and agricultural production plan, including a time frame in which the \$3,000.00 annual gross profit must be shown, in effect;
 - (2) In the case of lands contracted for recreational uses or open spaces uses, that each of the parcels is capable of being used in a manner consistent with the intent of the Land Conservation Act and this resolution; and
 - (D) Prior to the sale of any parcel, a contract application is made by the prospective owner in the manner outlined in this resolution, and the contract is entered into with the County within thirty (30) days from the date of sale. Failure to enter into a new contract will cause the County to schedule a public hearing to consider cancellation of the contract as provided herein.
- 15. If the owner of property under contract desires to change the land use provided for in the contract to another land use allowed under this resolution, he shall make application for a new contract as provided herein.

SECTION VII. Effects of Resolution

This resolution shall have the following effects as provided for herein:

- This resolution shall replace Board of Supervisors Resolutions 75-93 and 77-247 and shall become the County's current resolution for the effectuation of the Williamson Act; and
- This resolution shall have the effect of eliminating the Land Conservation Act Advisory Board which has been replaced in function relating to the Williamson Act by the Nevada County Agricultural Advisory Commission.

SECTION VII. Effects of Resolution

This resolution shall have the following effects as provided for herein:

- This resolution shall replace Board of Supervisors Resolutions 75-93 and 77-427 and shall become the County's current resolution for the effectuation of the Williamson Act; and
- This resolution shall have the effect of eliminating the Land Conservation Act Advisory Board which has been replaced in function relating to the Williamson Act by the Nevada County Agricultural Advisory Commission.

PASSED AND ADOPTED by the Board meeting of said Board, held on the $_$			-	
by the following vote of said Board:	Ayes: Noes:			, Joel Gustafson, Crawford Bost
ATTEST;	Absent:	None		
CATHY R. THOMPSON Clerk of the Board of Sypprvisors By Cattly A. Jampan	Abstain	Abstain: None Joel & Sustafaon		
		0	/ Ch	airman /

DATE	COPIES SENT TO			
1/22/88	Agric. Adv. Commission			
	Agric. Commissioner The			
	Planning (3)\W			
	Co. Counsel De			
	Farm Advisor ~~			
	RCD			
	Soil Conservation Service			
<u> </u>	Assessor Am Chare			
	// //			
Treasurer 4.				
\sim				



RESOLUTION No.94518

OF THE BOARD OF SUPERVISORS OF THE COUNTY OF NEVADA

A RESOLUTION AMENDING RESOLUTION NO. 88-36
PERTAINING TO THE RULES AND REGULATIONS FOR
EFFECTUATION OF THE CALIFORNIA CONSERVATION
ACT OF 1965 (KNOWN AS THE WILLIAMSON ACT) TO
PERMIT TRANSFERS OF OWNERSHIP BETWEEN
IMMEDIATE FAMILY MEMBERS

WHEREAS, on January 19, 1988, the Board of Supervisors of the County of Nevada adopted Resolution No. 88-36 revising and replacing Resolution Nos. 75-93 and 77-274 establishing the local rules and regulations for effectuating the Williamson Act; and

WHEREAS, said Resolution allowed new contracts to provide for subdivision of contract lands under appropriate circumstances; and

WHEREAS, the Board of Supervisors has determined that the ability to subdivide contract lands consistent with the Williamson Act and the Subdivision Map Act made available to new contracts should also be made available under existing contracts by amendment thereto upon the mutual agreement of all parties.

NOW, THEREFORE, BE IT HEREBY RESOLVED BY THE BOARD OF SUPERVISORS OF THE COUNTY OF NEVADA, STATE OF CALIFORNIA that the Rules and Regulations for Effectuation of the California Land Conservation Act of 1965 (known as the Williamson Act) as contained in Resolution No. 88-36 are amended as follows:

 The definition of AGRICULTURAL PRESERVE in Section I, is hereby amended to read as follows: "AGRICULTURAL PRESERVE. An area which is contractually restricted to agricultural, public recreation or open space uses. Such preserves shall be established for the purpose of preserving a maximum amount of the limited supply of agricultural land and discouraging premature and unnecessary conversion of agricultural land to urban uses by placing restrictions upon the use of land within them, pursuant to the purposes of this resolution. Such preserve may also be established even if it contains no prime agricultural land, provided that the land within the preserve is subsequently restricted to agricultural, recreational, open space or compatible uses."

- 2. Subsection 16 is hereby added to Section VI, Contracts, to read as follows:
 - "16.(A) Nothing contained in these rules and regulations or in the provisions of any existing Williamson Act contract shall prevent the transfer of ownership from one immediate family member to another of a portion of land which is currently designated as an agricultural preserve if all of the following conditions are satisfied with regard to both the parcel to be transferred and the parcel remaining:
 - (1) The parcels are large enough to sustain agricultural uses permitted under the Williamson Act contract and in no event smaller than 10 acres in size in the case of prime agricultural land or 40 acres in the case of land which is not prime agricultural land.
 - (2) The parcels conform to the applicable local zoning and land division ordinances and applicable general plan designations.
 - (3) The parcels comply with all applicable requirements relating to agricultural income and permanent agricultural improvements imposed by the existing contract covering the land of which the parcel to be transferred is a portion.
 - (4) There exists a written agreement between the immediate family members who are parties to the proposed transfer that the parcels will be operated under the joint management of the

parties subject to the terms and conditions and for the duration of the existing contract.

- (B) A transfer of ownership described in subsection (A), supra, shall have no effect on any existing contract executed under the authority of the Williamson Act and these rules and regulations covering the land of which a portion is being transferred. The portion so transferred shall remain subject to that contract.
- (C) For purposes of this subsection 16, "immediate family" means the spouse of the landowner, the natural or adopted children of the landowner, the parents of the landowner, or the siblings of the landowner.
- (D) Nothing contained in this subsection 16 shall prevent the transferee of a parcel pursuant thereto from applying for a new contract separately covering the portion transferred, provided all other parties subject to the terms and conditions of the existing contract consent in writing and request an amendment of the existing contract to delete the transferred portion from its coverage, which amendment may be summarily agreed to by the Board of Supervisors."

PASSED AND ADOPTED by the Board of	•		-	•
meeting of said Board, held on the	11 (1)	$_$ day of $__$	October	, 199
ATTEST; CATHY R. THOMPSON Clerk of the Board of Supervisors By Lathy L. Marph	Ayes:		Dave Tobiassen, Kare Bill Schultz, Sam D	
	Absent:	None.		
	Abstain:		ll Schutt)
/ /			Vice Chairman	5
		-	_	
		DATE	COPIES SENT T	0
		10-13-94	Counsel KA	

- 3 -

\hed\willact3.res

Assessor

Planning /

Lan

Nevada City Engineering c/o Ken Baker Amendments:

1990 Amendment; Deleted the former second paragraph.

Collateral References:

Miller & Starr, Cal Real Estate 2d § 20:93.

n shall y cities

of land were on, or

ing to

arings ⊌hich ⊌hich

erred at to which

n of

ived ived

not

ould

inds sion i by

> cal to iin m, in of

in

§ 51230. Establishment of preserves; Notice and hearing; Boundaries; Minimum acreage; Contiguous parcels; Inclusion and restriction of nonagricultural land

Collateral References:

Ehrman & Flavin, Taxing California Property (3d ed) §§ 25:04, 25:05.

§ 51230.1. Transfers of ownership between immediate family members

- (a) Nothing contained in this chapter shall prevent the transfer of ownership from one immediate family member to another of a portion of land which is currently designated as an agricultural preserve in accordance with the provisions of this chapter, if all of the following conditions are satisfied:
- (1) The parcel to be transferred is at least 10 acres in size in the case of prime agricultural land or at least 40 acres in size in the case of land which is not prime agricultural land, and otherwise meets the requirements of Section 51222.
- (2) The parcel to be transferred conforms to the applicable local zoning and land division ordinances and any applicable local coastal program certified pursuant to Chapter 6 (commencing with Section 30500) of Division 20 of the Public Resources Code.
- (3) The parcel to be transferred complies with all applicable requirements relating to agricultural income and permanent agricultural improvements which are imposed by the county or city as a condition of a contract executed pursuant to Article 3 (commencing with Section 51240) covering the land of which the parcel to be transferred is a portion. For purposes of this paragraph, if the contracted land already complies with these requirements, the portion of that land to be transferred shall be deemed to comply with these requirements.
- (4) There exists a written agreement between the immediate family members who are parties to the proposed transfer that the land which is subject to a contract executed pursuant to Article 3 (commencing with Section 51240) and the portion of that land which is to be transferred will be operated under the joint management of the parties subject to the terms and conditions and for the duration of the contract executed pursuant to Article 3 (commencing with Section 51240).
- (b) A transfer of ownership described in subdivision (a) shall have no effect on any contract executed pursuant to Article 3 (commencing with Section 51240) covering the land of which a portion was the subject of that transfer. The portion so transferred shall remain subject to that contract.
- (c) For purposes of this section, "immediate family" means the spouse of the landowner, the natural or adopted children of the landowner, the parents of the landowner, or the siblings of the landowner.

Amended Stats 1987 ch 232 § 1.

Swampheliness on a Labourous ...

Amendments:

1987 Amendment: (1) Substituted "all" for "both" before "of the following" in the introductory clause of subd (a); (2) substituted subds (a)(1) and (a)(2) for former subds (a)(1) and (a)(2) which read:

AGRICULTURAL PRESERVE. An area which is contractually restricted to agricultural, public recreation or open space uses. Such preserves shall be established for the purpose of subsequently placing a prohibition on the subdivision of any parcel of parcels under contract, and preserving a maximum amount of the limited supply of agricultural land and discouraging premature and unnecessary conversion of agricultural land to urban uses by placing restrictions upon the use of land within them, pursuant to the purposes of this resolution. Such preserve may also be established even if it contains no prime agricultural land, provided that the land within the preserve is subsequently restricted to agricultural, recreational, open space and or compatible uses.