### GENERAL PLAN AMENDMENT AND REZONE




GPA20-0002; RZN20-0003; PFX20-0002; EIS20-0002 lan Gray

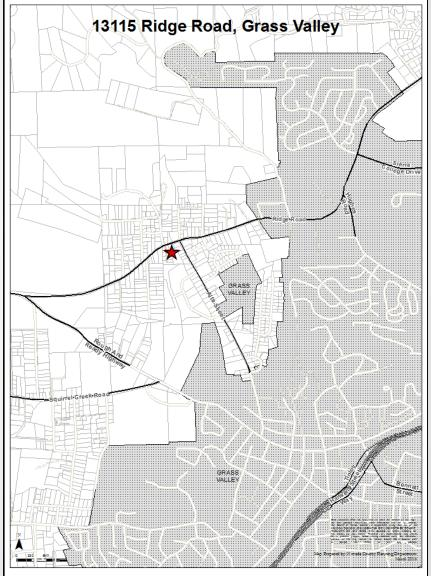
Board of Supervisors December 15, 2020

## Background

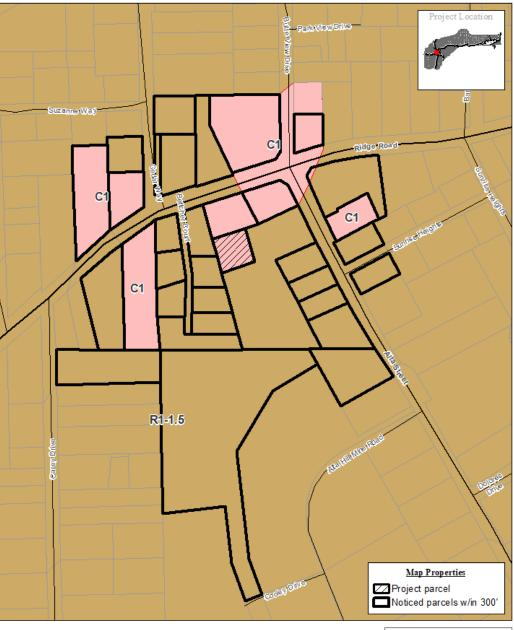
- May 21, 2015- NCCFD Board of Directors declare all properties as surplus
- March 10, 2016- NCCFD Originally Submitted GPA Application (NC)
  - PC: May 26, 2016- (3-0, 2 absent vote); BOS: August 9, 2016 (no action)
- Current Project:
  - General Plan Amendment (GPA20-0002): From PUB to RES
  - Zoning District Map Amendment (RZN20-0003): From C1 to R1
  - Petition for Exception to Driveway Standards (PFX20-0002): Allow for reduced Driveway Easement Width
- November 12, 2020- Nevada County Planning Commission

## 13315 Ridge Road, Grass Valley





#### Gray General Plan Amendment and Rezone Zoning, Vicinity and Public Notice Map

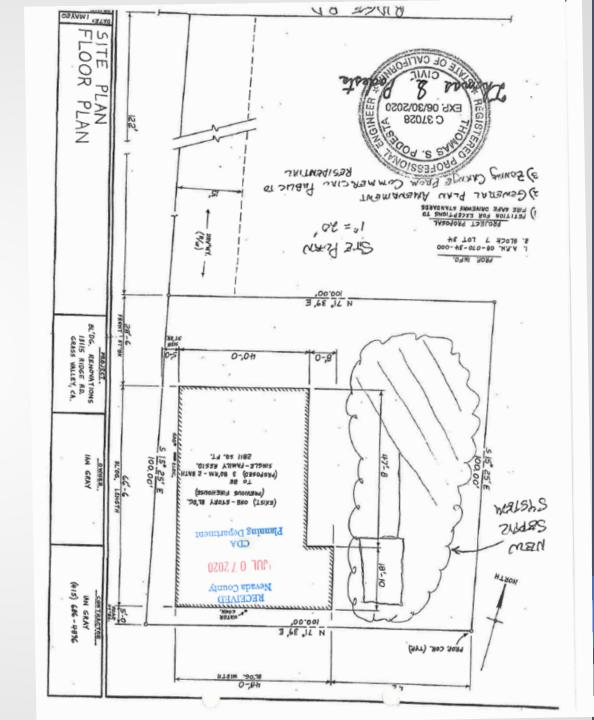


terp manufale of terr has here made in assers for errowing of the major of the part of the

## Project Site

- APN: 008-070-034
- Size: 0.23-acres
- Zoning: C1
- General Plan: PUB
- Community Region: Grass Valley SOI
- Surrounding Uses: Residential, Some Commercial
- Site Characteristics:
  - 2,792 sq. ft
  - 91% impervious surface
- Access: Ridge Road via paved driveway
- Water: NID
- <u>Sewer</u>: Septic

### Site Plan



# Site Photos



Southern View from Ridge Road



Southern View down Western Prop. Line




Northern View of Ridge Road



Western View of Rear Prop. Line



Western View of Building/Parking
Area



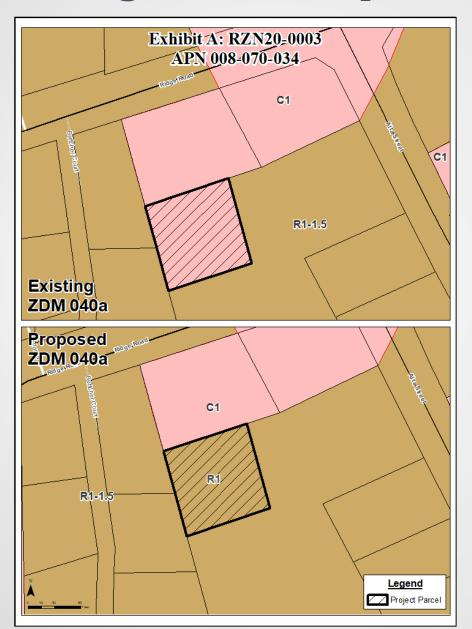
Interior View

## GP Land Use Map Amendment



- Existing: Public (PUB)
- Proposed: Residential (RES)
- <u>PC Recommendation</u>: Approve, 3-1, 1 absent vote (November 12, 2020)

## Zoning District Map Amendment



- Zoning District Map No. 40a
- Existing: Public (P)
- Proposed: Single Family Residential (R1)
- PC Recommendation:
   Approve, 3-1, 1 absent vote
   (Nov. 12, 2020)

## Environmental Review (EIS20-0002)

- Draft Initial Study/Recommended Negative Declaration
- Public Comment Period Oct. 7, 2020-Oct. 27, 2020
- Project will allow for conversion of structure to a residential use
- Determined that residential uses would be compatible with surrounding land uses
- Found that no significant impacts would occur as a result of project
- No Adverse comments received
- Planning Commission Recommended 3-1, 1 absent to approve (November 12, 2020)

## Zoning and General Plan Consistency

- Project is compatible in size and intensity with surrounding uses
- General Plan Policy 2.6: Economic Study- Add to property value/Increased tax revenue
- Petition for Exception- Reduce Driveway Easement Width
  - NCCFD, Office of the County Fire Marshal and DPW Support
- Impervious Surface/Rear Yard Setback

### PC Recommendation

- November 12, 2020 3-1, 1 absent vote
  - Approve the Resolution for the Negative Declaration
  - Approve the Resolution for the Petition for Exception
  - Approve the Resolution approving the General Plan Amendment
  - Adopt the Ordinance approving the Zoning District Map Amendment