# Redistricting Public Hearing 11/09/2021



#### **Process Review**

- Today's Goal:
- Public and Board input on current map scenarios

#### Next Steps:

- Updated Map scenarios (2) posted by Nov. 11<sup>th</sup>
- Public Hearing on November 16<sup>th</sup>
- Final map creation, posted by December 9<sup>th</sup>
- Board map adoption December 14<sup>th</sup>



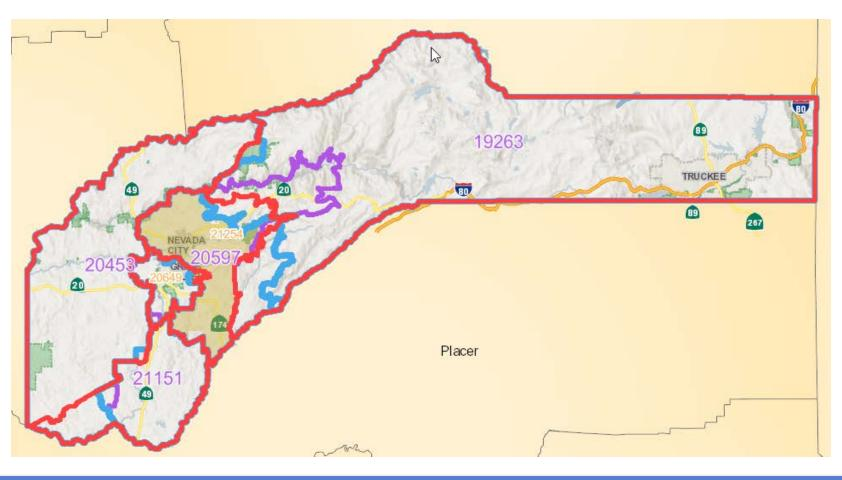
## Top District Map Guidelines

- 1. No more than 10% total deviation from lowest to highest population district.
  - e.g. low district of -4% and high District of 3% would total to 7%
  - Ideally no more than 2% deviation for a district
  - 1% deviation = 205 residents in Nevada County

#### 2. Keep Communities of Interests whole

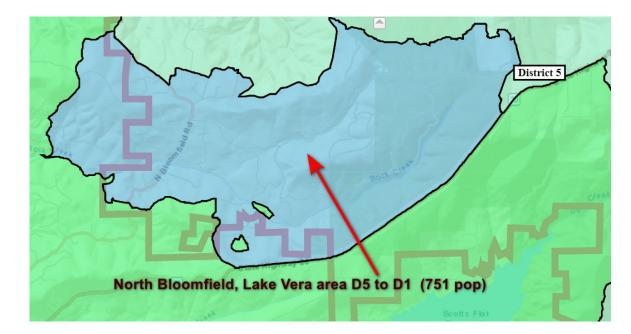


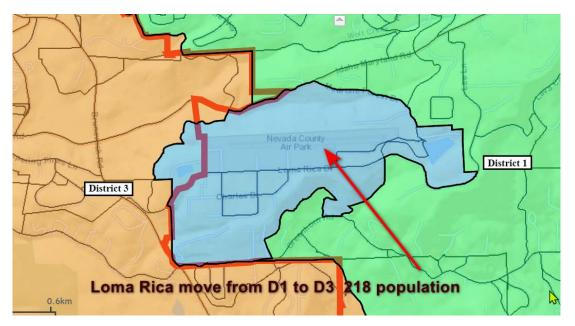
#### Draft Map Scenario Objectives





## North Bloomfield, Lake Vera – 751 population

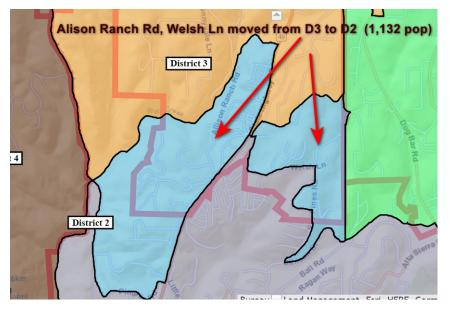


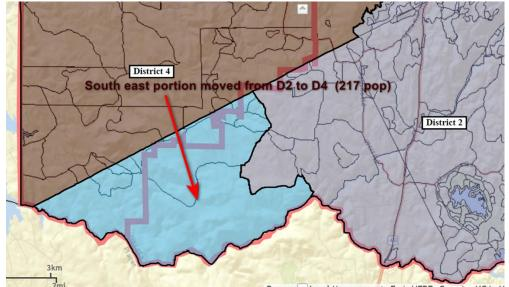




# Loma Rica – 218 population

## Alison Ranch Rd, Welsh Lane 1,132 population









#### Southeast District 2 – 217 population

# Map Options Public Hearing

- Option 1
- Option 2
- Option 3
- Option 4



# Airport / Loma Rica



#### **Process Review**

- Today's Goal:
- Public and Board input on current map scenarios

#### Next Steps:

- Updated Map scenarios (2) posted by Nov. 11<sup>th</sup>
- Public Hearing on November 16<sup>th</sup>
- Final map creation, posted by December 9<sup>th</sup>
- Board map adoption December 14<sup>th</sup>

